

Information



Information 2024 Vol.95-

Minato Mirai / Higashi-Kanagawa Waterfront Promotion Division, Urban Development Bureau, City of Yokohama 6-50-10 Honcho, Naka-ku, Yokohama 231-0005, Japan Tel +81 45-671-2038 Fax +81 45-651-3164

General Incorporated Association Yokohama Minato Mirai 21

3F. Queen Mall, Queen's Square Yokohama, 2-3-5 Minato Mirai, Nishi-ku, Yokohama 220-0012, Japan Tel +81 45-682-0021 Fax +81 45-682-4400





Development of a charming and retaining aroun environment	
Concentration of diverse functions through ————————————————————————————————————	P1
Promotion of Area Management	P1!
History of Minato Mirai 21	P18

Development Map

Development of a charming and relaxing urban environment — P10

| Yokohama: Leading Japan into the Future |

Creation of bustling and lively urban spaces ——

Since the opening of its port in 1859, Yokohama has been prosperous as a place of exchange for people, cultures and goods from around the world while cultivating an open, enterprising spirit. It is also where modernization of Japan originated and has been developing as a city that is open to the world. Even today, Yokohama is growing as an international city with a population of 3.77 million people. Yokohama has a highly developed urban environment required for business, including one of the largest international trading ports in Japan, a high degree of accessibility from various parts of the Tokyo metropolitan area such as the re-expanded, internationalized Haneda Airport, green living environment, competent human resources and the extensive market of the Tokyo metropolitan area. Not only a perfect base for business, Yokohama is a vibrant, entertaining city that is extremely popular with both domestic and overseas tourists, and a favored site for conventions. In this publication we focus on Minato Mirai 21, a remarkable initiative.

Especially, Minato Mirai 21 district is now firmly established as an outstanding business environment that also offers fascinating glimpses of history and stunning waterfront scenery. Minato Mirai 21 is already one of the strongest people magnets in Japan, and yet it is still a work in progress. Future plans include a greater focus on business and commercial entities, accompanied by innovative creation facilitated by human exchanges. Our aim is to shape an environment in which an urban culture is nurtured by making full use of the port's historical assets and the area's cultural and musical facilities.

Yokohama Today

CONTENTS

Population Households Gross municipal product Per capita income Value of trade through Yokohama Port 14.9767 trillion yen [2022] Private business establishments Private-sector employees Universities and colleges

438.01km² [January 1, 2024] 3,769,220 [January 1, 2024] 1,800,100 [January 1, 2024]

14.632 trillion yen [FY2020]

3,316,000 yen [FY2020]

142.457 [2021]

16 [December 20, 2023]

1965 1980 1983 1989 1994 2005 2024

Project Concept

"The Minato Mirai 21 Project" is a project to create a new city center along the waterfront of Yokohama. When the project was first proposed in 1965, during the period of rapid economic growth, Yokohama was experiencing growing pains from rapid residential development and population growth as a suburb of the expanding capital city of Tokyo. The downtown area of Yokohama was largely destroyed during WWII, and its subsequent requisitioning by the occupying American forces precluded the chance for any systematic rebuilding. As a result, trading companies and other businesses moved their operations to Tokyo. At the same time, the area around Yokohama Station began to flourish as a connection point for rail lines leading to suburban areas, creating a vigorously developing area separate from the old downtown districts of Kannai / Isezakicho.

Yokohama thus failed to join in on the post-war recovery boom and had little choice but to become a commuter center for Tokyo. With a view to breaking this trend and creating a unique and independent city, the City of Yokohama proposed six major interlocking, strategic projects in 1965.

- 1) Yokohama City Center Redevelopment Project
- 2 Kohoku New Town Construction Project
- ③ Kanazawa Frontage Reclamation Project
- 4 Rapid Transit Railway (Subway) Construction Project
- (5) Express highway Network Construction Project
- Yokohama Bay Bridge Construction Project

"The Minato Mirai 21 Project" is a core project of Yokohama City Center Redevelopment project.

Primary Objectives

1. A More Independent Yokohama

Prior to the Minato Mirai 21 project, Yokohama's city center was divided into two areas: the Kannai / Isezakicho District and the Yokohama Station Area District. Minato Mirai 21 District consolidates and integrates the two areas and concentrates the various functions of offices, cultural facilities and commercial establishments in these areas. This creates jobs and bustling recreational areas for citizens, invigorates the local economy and establishes an economic infrastructure that enhances Yokohama's self-sufficiency.

2. A Transformed Role for the Port

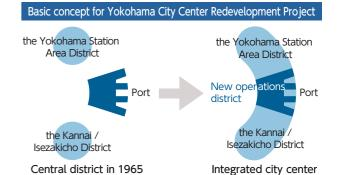
The introduction of wide expanses of parkland and green space. such as Rinko Park and Nippon-maru Memorial Park, is creating a waterfront environment where people can relax and enjoy themselves. The port also houses a variety of international conference facilities and central port administration services.

3. A Decentralized Capital Region

The Minato Mirai 21 project is designed to facilitate decentralization of the official, commercial and international conference functions formerly concentrated in Tokyo and to promote more balanced metropolitan development.

Yokohama City Center Redevelopment Project

The Yokohama City Center Redevelopment project aims to realize the integration and redevelopment of the Kannai / Isezakicho District, which was the original city center after the opening of the Yokohama Port, and the districts around Yokohama Station, where urbanization advanced rapidly during and after the era of rapid economic growth. Sandwiched between these two urban centers, the waterfront area was home to thriving piers and shipyards during the period of rapid economic growth, however, now that these functions have either become obsolete or been relocated, it is intended to consolidate business and other urban functions into the abandoned sites and integrate and strengthen the two city centers.



Urban Vision

1. A Round-the-Clock Cosmopolitan Cultural City

PACIFICO Yokohama (Pacific Convention Plaza Yokohama) integrates office, cultural and commercial facilities in proximity to urban housing, enabling the area's extensive convention facilities to serve as a center for cross-cultural exchange. A lively, appealing, cosmopolitan city in tune with trends from across the globe is emerging.

2. A 21st Century Information City

Minato Mirai 21 is an information city, buzzing with a constant stream of economic and cultural information. It is attracting a cluster of high-tech, knowledge-intensive, global enterprises' executive HQ and R&D operations, as well as divisions of many government agencies.

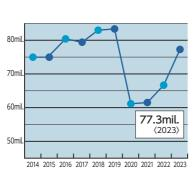
3. An Inviting City Offering Ample Waterfront, **Green Space and Heritage**

Harmony between people and nature is emphasized, highlighting the waterfront's charm and treasuring green spaces. Preserving the Aka-Renga Soko (red brick warehouses) and stone docks evoking Yokohama's historical heritage, Minato Mirai 21 forms a spacious city environment framed by the sea and attractive greenery, and steeped in historical ambience.

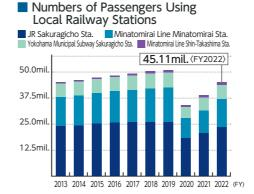
The Minato Mirai 21 Project Today




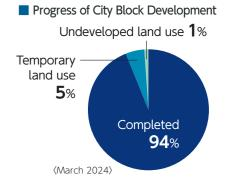












Initiatives for Infrastructure Development

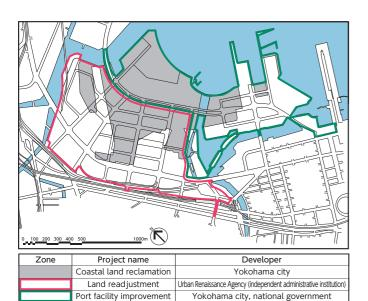
Land Reclamation

The land reclamation work started in December 1983, and was largely completed by March 1998 with the successful reclamation of the Shinko area.

Status Central District: The Central District (59.9ha) was completed in April 1992 except for a limited area. The Takashima District (5.5ha) was completed in November 1996.

> Shinko District: The Ichimonii District (7.3ha) was completed in April 1995. Area between two jetties (1.2ha) was completed in March 1939.

Area 73.9ha Developer



Land Readjustment

A land readjustment program was the basis for developing the Minato Mirai 21 Central District. Re-plotting was implemented in June 2006, and the readjustment program was completed by March 2011.

Status Work has been completed on Sakuragicho Station Square, Minato Mirai odori, Routes 1 - 6 and other roads, Grand Mall Park and

Schedule November 1983 to March 2011 (five-year liquidation period included). Area 101.8ha

Developer Urban Renaissance Agency (independent administrative institution) History Nov. 1983 Construction Minister authorizes land readjustment for 35.1ha.

July 1987 Modification of land readjustment plan authorized (expanded to 63.4ha). Jan. 1989 Modification of land readjustment plan (expanded to 74.3ha).

Mar. 1992 Former Takashima Yard District (21,9ha) authorized incorporated into the area.

Feb. 1995 Modification of land readjustment plan authorized (extended to 2003, including 5-year liquidation period). Mar. 1999 Modification of land readjustment plan authorized (extended to

2010, including 5-year liquidation period; expanded to 101.6ha). Sep. 2003 Modification of land readjustment plan authorized (expanded to101.8ha).

Dec 2005 Modification of land readjustment plan authorized June 2006 Land readjustment replotting announced.

Mar. 2011 Land readjustment completed.

Port Facility Improvement

Port facility improvement efforts, including new green spaces, roads and other port-related facilities, are mostly complete.

Status The development of Rinko Park, domestic berths and other facilities has been completed except in a few areas.

Start of work 1983

Developers Yokohama city, Ministry of Land, Infrastructure, Transport and

Central District Plan



To provide a firm legal status for the self-administered rules and regulations specified in the Basic Agreement on Town Development, the district plan stipulated in the Minato Mirai 21 Central District Plan was officially established in October 1989. It provides detailed guidelines for building construction, parks and other facilities, to ensure they match the distinctive character of the district.

The objective of Minato Mirai 21 is to create a busy,

attractive area that also offers employment to local citizens.

Under the City Planning Law, the entire area is designated a

Urban Planning (Zoning)

commercial area.

Commercial zone: Building coverage of 80%; Capacity ratio of 800% Commercial zone: Building coverage of 80%; Capacity ratio of 600%

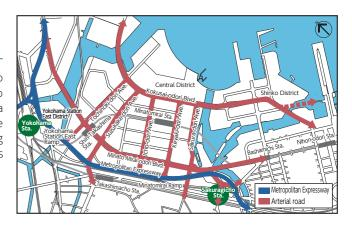
Commercial zone: Building coverage of 80%; Capacity ratio of 400%

Shinko District Plan

In April 1997, the Minato Mirai 21 Shinko District Plan was adopted to foster a relaxed cityscape to contrast with the futuristic clusters of towers that make up the Central District.

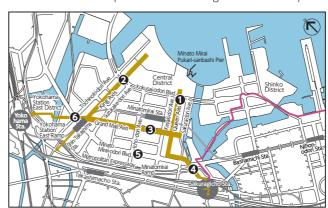
Arterial Roads ~A network of roads linking the district to outer areas~

Two major arterial roads support the urban functions of Minato Mirai 21. Minato Mirai-odori Boulevard connects the district to Kanagawa Route 1 Yokohane Line. Kokusai-odori Boulevard is a split level (above and below ground) bayside road connecting the Shinko District and Yamanouchi District. Thoroughfares connecting these two major arterial roads are named for the different species of trees planted along each.



User-Friendly Pedestrian Network

Minato Mirai 21 district contains diverse pedestrian spaces Queen Axis built around three main axes: the Queen Axis, which extends from Sakuragicho Station towards the seafront; the King Axis, which extends from Yokohama Station towards the seafront; and the Grand Mall Axis, which connects these two axes in the central area. In addition, pedestrian and vehicle traffic lines are separated using pedestrian decks, resulting in a pedestrian network that is both pleasant and offers good accessibility.







②King Axis



Grand Mall Axis

♠ Moving Walkway
♠ Minato Mirai-odori 2go Footbridge

Main pedestrian network — Kaiko Promenade





Development of transportation infrastructure

Service started March 1989 Service started January 2023 Service started March 2010

Diverse Traffic Modes for Enhancing Movement

Water Traffic

Exploiting the district's waterfront location, marine access is secured in addition to land transportation. Waterbus and other services

are operated out of Shinkofutosanbashi Pier and other piers.



Minato Mirai Pukari-sanbashi Pier

Complete November 1991

Size Piers: Two floating piers (with 4 berths), 70m and 50m long Terminal: A two-story steel-frame building with floor space of 500m,

this floating structure rises and falls about 2m twice daily with the tides

◆Pier Aka-Renga ◆Pier Zou-No-Hana

Complete March 2004 Size Pier: 50m x 8m Size Pier: 25m x 4.5m

Shinkofutosanbashi Pier Complete September 2020

Size Pier: 18m x 3.5m

Urban - Type Circular Ropeway

A ropeway linking Sakuragicho Station with Shinko Pier. This exciting alternative means of transportation allows people to get around easily while also enjoying views of Minato Mirai from 40m up in the air.



Facility overview: Total length 630m, max capacity per cabin 8 people All cabins have wheelchair accessibility

Buses

The Minato Mirai 21 District is connected directly to both Haneda Airport and Narita Airport by shuttle buses. Multiple local bus lines are in operation within the district, in addition to the Akai Kutsu buses that travel around nearby tourist spots, and the Bayside Blue articulated bus that links major waterfront facilities located between the east exit of Yokohama Station and the Yamashita Pier.



BAYSIDE BLUE

Ground Improvement and Liquefaction Prevention

In reclaiming land and preparing ground for urban infrastructure comprising roads and residential districts in the central area of Minato Mirai 21, various ground improvement measures are implemented in consideration of earthquakes, ground subsidence and the like. Sediment of varying particle sizes offering greater resistance to liquefaction is used for reclamation work, while the ground improvement measures indicated below are also adopted:



This method entails creating columns of sand at uniform intervals in soft ground so that the water contained in the ground (which causes ground subsidence) can be quickly drained away in order to reduce the risk of land subsidence.

 Cement Deep Mixing Method for Improving Ground under Roads This method entails strengthening ground by mixing cement and other reinforcing materials into soft ground.



Utility Tunnels

Utility tunnels in the ground under the main traffic arteries are used to facilitate Minato Mirai 21's vital shared urban utility services. Situating these facilities under the roads effectively utilizes underground space, improves disaster-resistance and enhances the appearance of the city. These facilities were progressively installed from 1983 in the Central District as part of the Minato Mirai 21 development, and completed in 2004. Utility tunnels for electric power cables are currently being installed in the Shinko District.

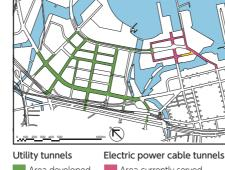
Status The main common utility tunnel runs for approximately 7.0km under Minato Mirai-odori Boulevard, Kokusai-odori Boulevard, Icho-dori Avenue, Keyaki-dori Avenue, Sakura-dori Avenue and Sakuragi-Higashi Totsuka Route. Facilities Water pipes, communication lines, power lines, gas pipes, district heating and cooling ducts, etc. Developer Yokohama city

Direct burying and overhead line methods



When a utility unnel is constructed





Area developed Area currently served

Area planned for development

District Heating & Cooling System

Minato Mirai 21 district has adopted a districtwide cooling and heating system that centralizes the production, supply, and control of cold and hot heat sources for air-conditioning in buildings, thereby improving energy efficiency and realizing a safe urban life that is resistant to urban disasters. As the largest district cooling and heating system in Japan, multiple plants are connected by regional conduits installed in utility tunnels, and higher level energy utilization is advanced through improving environmental performance based on the prioritized operation of state-of-the-art equipment, enhancing supply reliability based on mutual backup between plants, and so on. As urban development progresses, new plants are being constructed within the Central District 52 Block Development Project plan in response to future stable supply needs, equipment renewal, etc.

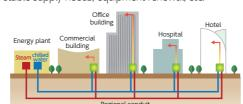
Start of heating service April 1989

Status The central plant and second plant are operating.

Service area capacity ◆Center Plant (Block 31) 6 floors above ground, 1 basement Floor space: 11.000m Cooling capacity: 21,598RT Boiler capacity: 165.5t/h *

◆Second Plant (Block 24) Basement floors 4-5 Floor space: 10,000m Cooling capacity: 46,600RT

Boiler capacity: 148.0t/h * Developer Minato Mirai 21 District Heating and Cooling Co., Ltd.

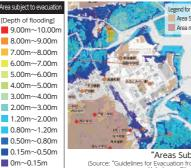


High Tide and Tsunami Countermeasures

The following measures to address high tides and tsunami in rivers and Yokohama Port have been incorporated into Minato Mirai 21 district.

⟨Central District⟩ • Revetment height: 2.7m~3.1m above sea level Height of residential land: 3.1m~5.0m above sea level

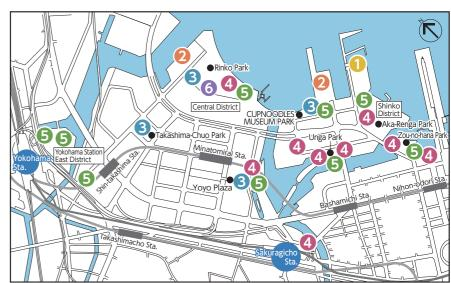
Furthermore, considering the forecast level of inundation in the event of the largest predicted tsunami, numerous signs showing height above sea level have been erected, and tsunami evacuation information boards and a tsunami warning communication system have been established to facilitate prompt evacuation.



Yokohama Maritime Disaster Prevention Base

This facility responds to marine disasters in Tokyo Bay and throughout the Kantoregion. It also serves as a base for rescue work and other emergency activities after a marine disaster.





Disaster prevention facility installation location

Earthquake-Resistant Quays 2

Earthquake-resistant quays are facilities that can receive ships carrying goods for everyday life or passenger ships at normal times. During times of emergency, such as after an earthquake, they can also act as transportation for emergency supplies

Facility Name Minato Mirai Earthquake-Resistant Quay 1 / Earthquake-Resistant Quay 2

Status The area behind it can be used as a temporary heliport. Water depth -7.5m

Quay length Yokohama city. Developers

Ministry of Land, Infrastructure, Transport and Tourism

Facility Name Shinko Wharf Quay 9 Status Shares the Shinko Pier Cruise Terminal.

Start of work 2014 Water depth -9 5m Quay length 260m Yokohama citv Developers




Emergency Underground Water Tanks ©

Underground drinking water storage tanks, in which inflow and outflow valves close when the water pressure goes down, are connected to the public water supply system via regular water service pipes.

Minato Mirai 21 district has four large-sized water tanks capable of supplying drinking water to 500,000 people for three days in the event of a disaster.

Locations Yoyo Plaza : 1.000m tank (completed 1993) Rinko Park 700m tank (completed 1994 CUPNOODLES MUSEUM PARK: 1,300m tank (completed 2000) 1,500m tank (completed 2005) Takashima-Chuo Park

Storage 4.500m (total area) Developers Yokohama city. Urban Renaissance Agency (independent administrative institution)



State at the time of installation

Signs showing height above sea level (all over the area)

Displaying height above sea level throughout the area serves to make people conscious of height in relation to sea level and enhance their awareness regarding evacuation and disaster prevention in the event



Tsunami Evacuation Information Boards 4

Tsunami evacuation information boards have been installed to inform people about where they should evacuate to from their current location and to assist them in conducting prompt and appropriate evacuation behavior.



Tsunami Warning Communication System 5

In the event where tsunami is expected to occur, this is a system of using loudspeakers to urge people to evacuate as quickly as possible.

Disaster Provisions Stores

Disaster provisions stores manage stockpiles of supplies for people who cannot easily return home after a disaster.







24 みなとみらい24 街づくり基本協

Basic Agreement on Town Development

In 1988, the Basic Agreement on Town Development under Minato Mirai 21 was signed between Central District landowners and other parties. The aim was for landowners to take the initiative in formulating rules for urban development, and then to share this basic philosophy in order to achieve balanced development. The agreement covers themes for urban development, vision for land use, and the following matters:

- Water and greenery
- Skyline, street scenery and vista
- Common space (active placement of public art, etc.)
- Activity floor
- Tone, and advertising structures
- Car and bicycle parking areas

With regard to buildings, it sets standards for minimum site scale, height, pedestrian networks and setback of exterior walls.

In addition, it stipulates the urban management systems needed for advanced information services, disaster prevention, environmental support, and for smooth integration with adjoining urban districts.

Skyline

The Central District of Minato Mirai 21 features a highly attractive urban skyline. In line with the urban framework, super-high-rise buildings are arranged in such a way that they form landmarks, and as an overall trend, the buildings gradually become lower moving from inland towards the waterfront. Moreover, scenic views looking towards the ocean are arranged from the main



vista points and buildings are constructed in such a manner that one can sense the presence of the ocean and port from even inland parts of the city.

Common Space

Common spaces are provided in all parts in order to create a bustling and abundant urban area. These common spaces are the intermediate areas that connect public spaces and buildings and are freely accessible to people. Such spaces are created in various ways in each facility by means of walk-through corridors, inner courtyards, open ceiling spaces and so on. Moreover, over 80 pieces of public art have been established in the area. These artworks help to create diversely expressive, friendly, and original spaces and nurture a richer culture.



MM Grand Central Tower



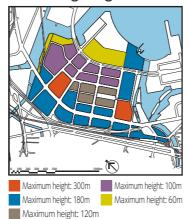
MM Park Building Minatomirai Center Building

Land Use Vision



Promenade zone Commercial zone

■ Building Height Limits



*Along Grand Mall,20m or lower within 10m of building line

Secure the spatial and visual unity of activity floors and externa spaces (sidewalk-style open spaces and common spaces)

spaces and

Activity floor

In order to enhance local vitality in the area, all buildings have activity floors on lower levels. Occupied by shops, showrooms, service facilities and other spaces that people are free to use, these activity floors serve to create a human-scale townscape while maintaining the continuity of the local vibrant atmosphere.



Shiseido Global Innovation center (S/PARK)

Pedestrian Network

Attractive pedestrian ways connecting each block have been established to create a network of pedestrian spaces in the city center.

The network is built around three main axes: the Queen Axis, which extends from Sakuragicho Station towards the international conference center; the King Axis, which is a verdant open mall designed with consideration given to the ocean view; and the Grand Mall Axis, a wide and verdant open mall that intersects and connects these two routes. Moreover, to generate greater urban activity, numerous attractive

facilities are established on an activities floor in parts adjacent to the

Width: Over 15m Width: Over 12m ---- Width: Over 8m ---- Width: Over 6m ----- Width: Over 4m



Blvd. District

Guidelines for the Urban Landscape of the Central District


The aim is to improve the urban landscape in accordance with rules outlined in the Landscape Plan under the Landscape Act and the Urban Landscape Conference Zone in the Ordinance Governing the Creation of an Attractive Urban Landscape in Yokohama City. The basic topic headings are:

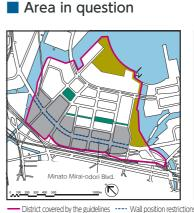
- Activity floor
- Pedestrian spaces

pedestrian network.

- Common space
- Parking areas
- Bicycle parkings
- Associated facilities, etc.
- Color
- Night-time lights
- Architectural design
- Skyline
- Roadside landscape
- Outdoor advertising
- Promoting activity

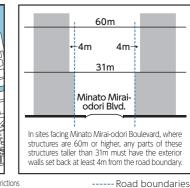






Minato Mirai-odori Blvd. District Important facilities

Important parks for urban landscape



Rules for Minato Mirai-odori

Yokohama Station East District

Transport Hub

Yokohama Station East block was developed as a transport hub directly connected to Yokohama Station, which is a key terminal station in the metropolitan region. Bus terminal functions are concentrated in Yokohama Sky Building, while Yokohama City Air Terminal (YCAT) connects Yokohama to Haneda Airport, Narita Airport, and numerous other locations in Japan. This district is also a terminal for local bus services.



Excite Yokohama22

The area around Yokohama Station, including Yokohama Station East blocks, is undergoing "urban development befitting the gateway of an international city" based on Excite Yokohama 22, which was compiled in 2009 as a plan for further advancing internationalization and environmental initiatives and making the station area more attractive and resilient in the event of a disaster and so on.

Creation of bustling and lively urban spaces

Creation of bustling and lively urban spaces / Shinko District

Redevelopment that Respects History and Scenery

The Shinko District connects Minato Mirai 21's Central District with the Kannai-Yamashita District, whose history stretches back to the earliest days of Yokohama's port. The Shinko District was first developed in the early 20th century to house Japan's first modern port. Landmark structures like the Aka-Renga Soko (red brick warehouses) and stone pavements still attest to this legacy. While carefully preserving its historical monuments and port scenery, the Shinko District is being upgraded with facilities to support its port-related businesses and open spaces to make the most of the tranquil waterfront setting.

Shinko Area Vision

The Shinko District has many distinctive features, from its numerous preserved historical landmarks to its island geography. Therefore, in contrast with the intensive land use and futuristic concept seen in the Central District, the Shinko District is pursuing a more relaxed streetscape that evokes the port and its history with the following themes:

1. Realizing a "Fun" City

We will proceed with the creation of a city overflowing with activity and fun, including operation of the port related facilities that support our 21st century port, facilities that contribute to the promotion of trade and international exchange, and green spaces that take advantage of our history and quiet inland waters to link our citizens and the port together.

2. Realizing a "Kind" City

We will proceed with the creation of a city that is kind to all who live there, including the creation of wide walkways with few height differences so that people may stroll at their leisure and in comfort, a promenade that runs around the waterfront, and the placement of easy to understand information signage.

3. Realizing a "Beautiful" City

We will create a beautiful city space, overflowing with an appeal that takes both history and the scenery into account in order to depict the perfect port-town vistas.

Guidelines for the Urban Landscape of the Shinko District

In order to create an attractive cityscape, a set of guidelines has been established based on the Landscape Plan under the Landscape Act and the Urban Landscape Conference Zone in the Ordinance Governing the Creation of an Attractive Urban Landscape in Yokohama City.

- ODesign streets and buildings to evoke a sense of continuity, open to the sea.
- 2Create a pleasant, open waterfront and shoreline.

2. History

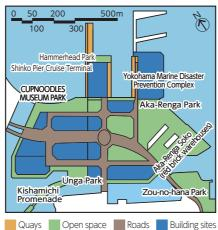
- 3 Preserve sightlines of the area's historic symbol, the Yokohama Red Brick Warehouses.
- 4 Limit building height and ensure design consistency to respect the historical nature of the area.

- **5**Create a sequential scenery, making use of the area's historical and port-like qualities.
- 6Create an enjoyable urban environment that encourages strolling.
- Design in consideration of the views of the area from surrounding higher areas.

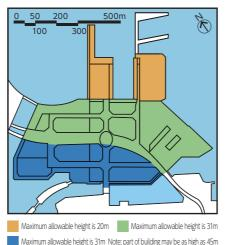


Land Use Plan

*lananese text only



Building Height Limits under District Plan



Green Space Network

Minato Mirai 21 makes use of its waterfront location with numerous green spaces linked by promenades to showcase the special features of the waterside environment. Including Grand Mall Park at the heart of the Central District, a green network covering the whole of Minato Mirai 21 is taking shape. Efforts are also made to create greenery that reminds people of the four seasons and nature throughout the entire area based on a program of high-level greening in and around roads and other public spaces and facilities.

Parks and open spaces (including plan

3 Zou-no-hana Park

4) Rest houses (Zou-No-Hana Terrace)

lawn space, terraced embankments,

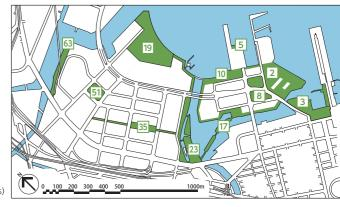
1 > 2006 2 > June 2009

breakwaters, etc.

5) Yokohama city

4) Open space, etc.

5) Yokohama city



Parks / Green Areas

2 Aka-Renga Park

- 1 \ 1989 2 \ April 2002 3 \ 5.7ha 4) The preserved platform of the former Yokohama Minato Station ruins of the old Yokohama Customs Office, lawn space, parking lot, etc.
- 5) Yokohama city

5 Hammerhead Park

- 1 > 2018 2 > August 2020 3 > 0.27ha 4 > Open space, deck, Hammerhead Crane, etc.
- 5) Yokohama city

10 MUSEUM PARK

CUPNOODLES

- 2) April 2001
- 4) Lawn space terraced embankments Glamping facility, emergency underground water tanks, etc. 5) Yokohama city

| Kishamichi Promenade / 17 Kisharriiciii Unga Park

8 Shinko Central Park

1 > 2001 2 > June 2005 3 > 1.1ha

- 1 > 1995 2 > July 1997 3 > 1.0ha (length: 500m)
- 4) Garden path along former railway bed, truss bridge, etc.
- 5) Yokohama city

Unga Park 1 > 1998 2 > September 1999 3\(\rightarrow\) 1.0ha 4\(\rightarrow\) Lawn space, water square, promenade, etc. 5\(\rightarrow\) Yokohama city

Development of a charming and relaxing urban environment

Zou-no-hana Park



4) Lawn space terraced embankments

tidal basin, parking lots, refreshment

/ newsstand, emergency underground,

Rinko Park





Grand Mall Park

Nippon-maru 19 Rinko Park Mėmorial Park

- 1 > 1984 2 > April 1985 (partly)
- 4) Sail Training Ship Nippon-maru (length: 97m, width: 13m, draft: 8m) Former First Dock of Yokohama Dock Co., Ltd. Yokohama Port

Museum, lawn space, shops, etc.

35 Grand Mall Park

- 1 \ 1987 2 \ November 1999
- 17 1967 27 November 1999
 2.3ha (Total length: 700m, width: 25m standard, 55m maximum)
 4) Facilities Circular Square, Yoyo Plaza, Art square, Cross Patio, Emergency Underground water tanks, etc.
- 5) Yokohama city, Urban Renaissance Agency (independent

51 Takashima-Chuo Park

- 1) March 2006 2) July 2007 3 \ 1.4ha
- 4) Lawn space, event space, playground, mist fountain, emergency underground water tanks, etc. 5) Urban Renaissance Agency
- (independent administrative

63 Takashima Suisaisen Park

water tanks, etc.

5) Yokohama city

2) March 1989 (partly)

1 > October 2010

3 > 9.3ha

- 2) May 2011 3) 1.3ha
- 4) Lawn space, terraced embankments. tidal basin, etc. 5) Urban Renaissance Agency
- (independent administrative

- 00 City block Nos.
- 1) Year of starting work / operation
- 2) Open 3) Area 4) Facilities
- 5 > Developers

Green Rooftops, Walls and Public spaces

Promotion of greening of private land is also ongoing within the area, with proactive greening of rooftops, walls and public spaces continuing apace. These measures can not only be expected to alleviate the heat island effect, cool the environment inside rooms, reduce energy consumption, and protect buildings and structures, but also bring a smoothing emotional effect to pedestrians.



MARK IS minatomirai

Wall greenery



Historical Heritage

- Important Cultural Property Yokohama City Certified Historical Structure







Dockyard Garden



- In addition to passing on valuable historical heritage to future generations, local historical assets are utilized to build attractive landscapes and create a walkable urban area. • Sail Training Ship Nippon-maru and Nippon-maru display dock
- (Former First Dock of Yokohama Dock Co., Ltd.)
- Aka-Renga Soko [Red Brick Warehouses]
- Dockyard Garden [Former Second Dock of Yokohama Dock Co., Ltd.]
- Kishamichi Promenade [former coastal line dead track embankment and three truss bridges (including the former Ookagawa Bridge)]
- Ruins of the Old Yokohama Customs Office, rail track, and turntable

33 Minato Mirai Business Square

33 MM Park Building

6) 16 stories(1 basement), 72m

7>Offices, shops, etc.

blocks

development of city

2)September 2004

7)Offices, shops, etc.

Insurance Co., Ltd.

4>3,300m

5>29,100m

■ PACIFICO Yokohama

- (hotel: August, Exhibition Hall: October,
- 6) National Convention Hall of Yokohama:
- 7 stories(1 basement) Exhibition Hall: 4 stories(2 basements)
- Conference Center: 7 stories(1 basement) 7) National Convention Hall of Yokohama
- Exhibition Hall: Exhibition Hall (pillar-free construction), Annex Hall, restaurants etc.
- 8) Ministry of Land, Infrastructure, Transport and Tourism, Pacific Convention Plaza Yokohama Corp.

PACIFICO Yokohama North CASBER

- 2) April 2020 4) 21.000m
- 5) 46 300m
- 6) 6 stories(1 basement), 36m 7) Multi-Purpose hall, conference rooms, etc.
- 8) Yokohama city, YOKOHAMA GLOBAL MICE, Inc.
- 9) Pacific Convention Plaza Yokohama Corp.

■ Yokohama International Organizations Center [Organizations]

Concentration of diverse functions through development of city blocks / Central District

- ·IUC for Japanese Language Studies
- FAO Liaison Office in Japan
- ·YOKE
- ·CITYNET Yokohama Project Office ·IFAD Liaison Office in Japan
- ·Y-PORT Center Office

(P) RINKO PARK PROJECT(*)

1)March 2024

- 3)FY 2025 (planned) 4>1.500m
- 5>1.600m 6>3 stories, 14m 8) RINKO PARK PROJECT



YOKOHAMA BAYCOURT CLUB HOTEL & SPA RESORT THE KAHALA HOTEL & RESORT YOKOHAMA

1)September 2017 2)September 2020

- 4>9,500m 5>48,100m
- 6>14 stories(1 basement), 60m 7) YOKOHAMA BAYCOURT CLUB HOTEL & SPA
- RESORT(138 guest rooms *Members only) THE KAHALA HOTEL & RESORT YOKOHAMA (146 guest rooms) 8)Resorttrust, Inc.

Yamanouchi District

60

59

56-1 65 54 53 45 41

Sim Takashima

51

63 62

61

33 Minatomirai Center Building CASBEE

32 OCEAN GATE MINATO MIRAI

1>September 2007

37 Mitsubishi Juko Yokohama Building

2>June 2010

1)October 2015

4>7.000m 5>55,500m

2)December 2017

6)15 stories, 82m

4)10.100m 5>95.200m

2>June 1994

5)110 900m

4>10.000m

6) 21 stories (2 basements), 100m

7) Offices, shops, nursery school, etc

7) Offices, shops, etc 8) Mizuho Trust & Banking Co., Ltd.

6)33 stories(2 basements), 152m

Mirai Industrial Museum. etc.

Corporation, Kenedix, Inc.

38 PIA ARENA MM

7>Arena(12,141 seats), etc

8) PIA Corporation

1)December 2017

2>July 2020

4>12.000m

7) Offices, shops, Mitsubishi Minato

8) Mitsubishi UFJ Trust and Banking

34 MARK IS minatomirai

6) 14 stories(2 basements), 60m

8) Tokio Marine & Nichido Fire

1>May 2011

37 Yokohama Connect Square

- 2)June 2013 4) 18 000m
- 5)116 000m

1) April 2020

2) April 2023-

8>KRF48 LLC

6)6 stories(4 basements), 37m 7) Shops, nursery school.

4>10,100m 5>122,000m

4>6,500m 5>53,000m

facilities, shops, etc.

8) NTT Facilities, Inc.

NTT DoCoMo. Inc

6) 22 stories (2 basements), 105m

7) Offices, info-communications

(253m from ground level to top

6) 28 stories(1 basement), 146m

7>Offices, Mitsui Garden Hotel

Yokohama Minatomirai PREMIER

(364guest rooms), shops, parking.

41 Yokohama Media Tower

8) Mitsubishi UFJ Trust and **Banking Corporation**



36 Yokohama Museum of Art

- 1>December 1985 2)November 1989 4)19.800m²
- 5)27 000m 6)8 stories, 45m

1) April 2019

2) April 2021

6) 10 stories, 47m

Kanagawa Burea

1>April 2002

2>April 2004

7) Offices, Shutoko MM Park

42 Leaf Minatomirai

6)12 stories(4 basements), 70n

Alfa Tokutei Mokuteki Kaisha

8) Mitsubishi UFJ Trust and

Banking Corporation.

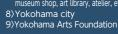
4>5,500m 5>47,700m

4) 2,500m

4>6,800m

5>52,000m

7) Exhibition rooms, lecture hall (240 seats) museum shop, art library, atelier, etc.



Metropolitan Expressway Co., Ltd. Kanagawa Bureau

A Metropolitan Expressway Co., Ltd.



23 Yokohama Port Museum

2>March 1989

Area> 7,200m 7)Museum,Yanagihara Art Museum, conference room (Training center), etc 8>Yokohama city



24 Queen's Square Yokohama

1)February 1994 2)July 1997(hotel: August 1997) .,...., 4>44,400㎡ 5>496,000㎡

6) Structure Tower A: 36 stories (5 basements), 172m Tower B: 28 stories(5 basements), 138m Tower C: 21 stories(5 basements), 109m

7) Towers A, B and C: Offices, pedestrian malls, galleries, commercial facilities (MINATOMIRAI TOKYU SQUARE) restaurants, Yokohama Minato Mirai Hall, etc.

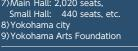
Hotel tower: Yokohama Bay Hotel Tokyu(480 guest rooms), restaurants, etc 8)Sumitomo Mitsui Trust Bank, Ltd. Mitsubishi Estate Co., Ltd., JGC HOLDINGS Corp., Yokohama city

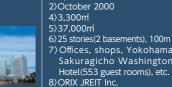
■Yokohama Minato Mirai Hall

1)February 1994 2) June 1998 (Small Hall: February 1998) 5)18.600m

6)7 stories(1 basement), 41m 7)Main Hall: 2,020 seats,

8>Yokohama city





2) July 1993 (hotel: September 1993)

6) High-rise block: 70 stories (3 basements), 296m 7) High-rise block: Offices, Yokohama Royal Park Hotel(603 guest rooms),

Dockvard Garden, etc.

8)Mitsubishi Estate Co. Ltd.

6)2 basements(depth: 10m,

length: 100m, width: 14m) 7)Outdoor event space 8) Mitsubishi Estate Co., Ltd.

26 CROSS GATE

1>April 1998



27 Yokohama Sakuragi Post Office

20

50 39

40

42

55-1 43 43

49 48 44 44

22 18

24

25

32

35 •

33 Mina

36

37

38 30

5>6.700m 6)7 stories, 34m 7)Post office



28

42 MM Grand Central Tower

- 4>13,000m
- 5>114.500m
- 7)Offices, shops, etc

8) Sumitomo Mitsui Trust Bank, Ltd.



1)October 2018

5)50 600m

8) Kanagawa University

6) 21 stories(1 basement), 100m 7) University facility, Research facility, etc.



5)12.000m 6>2 stories. 12m

1)October 2013

6)8 stories, 42m

2>April 2015

4)7.600m

5)35.700m




27 FUJISOFT Building

4>2,800m 5>30.000m



7)Shops, New Otani Inn Yokohama Premium(240 guest rooms),

offices, cinema complex, etc. Hulic Co., Ltd.



29 Kenminkyosai Plaza Building

1>May 2002

- 4>1.600m
- 5>16.000m 6 14 stories (2 basements), 70m 7)Offices, Kenmin Kyosai MIRAI
- HALL(300 seats), etc. 8) Kanagawa Kenminkyosai



31 Minato Mirai 21 District Heating and Cooling Center Plant

44 THE WESTIN YOKOHAMA The Apartment Bay YOKOHAMA 1)November 2019

4>9,600m 5>65,800m 6>23 stories, 100m

1)September 2007

2)December 2009

7)Offices, shops, etc.

4>5.500m

5>52.000m

7)THE WESTIN YOKOHAMA (373 guest rooms), The Apartment Bay YOKOHAMA(201 guest rooms), etc. 8) Sekisui House, Ltd

46 Yokohama Blue Avenue



44-2 LIVINGTOWN Minato Mirai

1) January 2023

5>2,700m 6>2 stories, 10m 7) Housing exhibition hall , Showroom ,



46 YOKOHAMA i-MARK PLACE

2>May 2014 4>11.500m 5>97.200m

6)14 stories, 65m

7) Offices, shops, etc. 8) Mizuho Trust & Banking Co., Ltd. (Shimizu Corporation)



46 Yokohama Nomura Building

45 Global Learning Center

1>March 2015 2>June 2017 4>9.000m 5>82.000m

6)17 stories, 89m 7)Offices, shops, etc. 8>Mitsubishi UFJ Trust and Banking Corporation, Nomura Real Estate

7)Training institute, shops, etc. 8)MUFG Bank, Ltd.,

Chitose Corporation



31 Minato Mirai 21 • Clean Center 1>April 1988

30 Bank of Yokohama Head Office Building

2>May 1991 4>2,000m 5>6,700m² 6)7 stories(1 basement), 40m 7>Office



7) Offices, shops, Yokohama Sakuragicho Washington

28 HULIC Minatomirai 1)September 2007 4>10,800m 5>105,900m 6>19 stories(1 basement), 94m

8\Sumitomo Mitsui Trust Bank, Ltd..

30 Nisseki Yokohama Building 2) July 1997 4>6,600m 5>75,000m 6>30 stories(2 basements), 133m 7) Offices, shops, Nisseki Yokohama Hall (400 seats), gas station, etc. 8) Mitsubishi UFJ Trust and Banking Corp.

2>February 1989 4>3.900m 5>11.000m

6)6 stories(1 basement), 44m 7) Heat supply plant, offices.

Heating and Cooling Co., Ltd.



47 KT building

1)December 2017 2)March 2020

6) 17 stories(2 basements), 85m

8) Mizuho Trust & Banking Co., Ltd.

6>15 stories(1 basement), 81m YOKOHAMA TOKYU REI HOTEI (234 guest rooms), hall[KT Zepp Yokohama](2,146 seats(standing)

THE PERSON NAMED IN COLUMN

47 Murata Manufacturing Minato MIRAI Innovation Center

4>7,400m² 5>65,000m

6) 18 stories(2 basements), 100m 7) Offices, research and development

(nursery school: July 2014) 4)3,000m (Head Office & the Annex 5)14.000m(Head Office & the Anne) 6)7 stories(1 basement). 40m(The Annex)





2) Conference Center: July 1991 National Convention Hall of Yokohama: April 1994) 4) 51,000m 5)167,700m

Large National Hall (seating up to 5,002), Marine Lobby, etc.

Conference Center: Main Hall: 1,000 seats, conference rooms, restaurants, etc. Hotel: InterContinental Yokohama Grand (594 guest rooms).



25 The Landmark Tower Yokohama

1>March 1990

Low-rise block: 5 stories(7 stories in one section) and 4 basements

observation lounge/Sky Garden, etc Low-rise block: Shops, Landmark Hall (510 seats)

■Dockyard Garden



1>April 1996 4>1,100m



1>January 2009 2)January 2012

6)26 stories(2 basements), 120m

43 Kanagawa University Minato Mirai Campus

1)May 1997 2)May 1999(Telecommunicationstower: October 1999)

2>April 2021



43 PRYME GALLERY MINATOMIRAI

1>June 2013 2>April 2014 4>7,800m

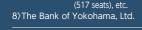
7>Showroom, shops, etc. 8)Okada Building Inc.



1>April 2002

6>21 stories(2 basements), 105m 7)Offices, shops, galleries, etc. 8) FLUISOFT Inc.

1>December 1990 2>September 1993 4\8 000m 5\86 000n 6) High-rise block: 28 stories (3 basements), 152m



Low-rise block: 4 stories

7) High-rise block: offices, shops, etc.

Low-rise block: Hamagin Hall Via Mare

8>Yokohama city



32 Keiyu Hospital 1)February 1993

9) ENEOS Real Estate Corporation

2>January 1996 5)Existing building: 34,500m Extension building: 900m 6)13 stories(3 basements), 60m 7) Clinic facilities (410 beds) restaurant, shops, etc

8)Kanagawa Keiyu Foundation



32 Kanagawa Prefectural Police Minatomirai Koban 1)November 1998 2>March 2000

4>600m 5>1,400m 6>4 stories(2 basements), 20m 8>Kanagawa Prefectural



8) KOEI TECMO GAMES CO., LTD.

1)May 2018 2)December 2020

laboratories Mulabol, etc 8) Murata Manufacturing Co., Ltd.

49 Shincron Head Office / The Annex 1)February 2013(The Annex)

7) Offices, nursery school, etc. (The Ann

diverse

MinatoMirai21 Central District Block 52 Development Project(*)

1)February 2024 3 May 2027 (scheduled) 4>11.800m 5>115.000m

art museum, shop, etc. 8) DK MinatoMirai Block 52 Specified



53 YOKOHAMA SYMPHOSTAGE ZEBReady _____ 1>April 2021 3>March 2024 4>20.600m

55-2 Minato Mirai Academy Building

5>183,000m 6>30 stories, 160m 7) Offices, shops, open innovation space, KEIKYU EX HOTEL MINATOMIRAI YOKOHAMA(150 guest rooms), etc. 8)OBAYASHI CORPORATION, Keikyu Corporation, NIPPON STEEL KOWA REAL

MINATOMIRAI 53 EAST LLC.

1>June 2015

2)August 2016

6>8 stories, 33m

7)School, dental clinic

8)Minatomirai Academy

4>3.600m

5>11,000m²



54 YOKOHAMA GRANGATE

1>August 2017 2) April 2020

4>13.500m

5>101,000m 6>19 stories, 98m 7) Offices, shops, conference hall, etc.



8)Mitsubishi UFJ Trust and Banking Corporation, SHIMIZU CORPORATION

56-1 Keikvu Group Headquarters

1>July 2017 4>3,600m 5>25,800m

6)18 stories(1 basement), 86m 7)Offices, KEIKYU Museum, nursery school, etc. 8) Keikvu Corporation

55-1 LG YOKOHAMA INNOVATION CENTER

4>4,000m² 5>35,900m

6)16 stories(2 basements), 90m 7)Research and Development Laboratories, offices, YUMESAKI GALLERY, etc.

8)LG Holdings Japan Inc.

56-2 Shiseido Global Innovation Center (S/PARK) 1)October 2016

2) April 2019 4>6.500m

5>56.000m 6)16 stories(1 basement), 77m 7)Offices, laboratories, shop, etc. 8)Shiseido Co., Ltd.



58 Yokohama Gate Tower

Mirai Museum of Art. shops.

1)April 2019 2)March 2022 4>9.300m 5>84,000m

1)August 2020 2)Sep 2023

7) Arena tower: K-Arena Yokohama

Hotel tower: Hilton Yokohama

Office tower: K-Tower Yokohama

8)Ken Corporation Ltd.

4>31,800m 5>118,400m

6) 28 stories. 100m

6) 21 stories(1 basement), 110m 7) Offices, shops, KONICA MINOLTA PLANETARIA YOKOHAMA, etc. 8)KAJIMA Corp., SUMITOMO LIFE INSURANCE Co., Mitsui Sumitomo Insurance Co., Ltd.

60.61 Music Terrace(K-Arena Yokohama. Hilton Yokohama)



59-A OK Minatomirai Building

1)December 2014 2)September 2016 4>6.900m 5>49.000m 6>11 stories, 52m



59-B PRYME COAST MINATOMIRAL

1) January 2015 2) June 2017 4)9,100m (including condominiums) 5)61,800m (including condominiums) $6\rangle 21$ stories(1 basement), 80m 7>the square hotel Yokohama Minatomirai(232 guest rooms)

8)Okada Building Inc. Mitsubishi UFJ

Trust and Banking Corporation

61 Yokohama Anpanman Children's Museum

2) July 2019 4>5,700m

6>4 stories, 18m

9) ACM Corporation



7>Galleries, shops, etc. 8) Nippon Television Music Corporation

62 HARBOR EDGE PROJECT(*)

(20,033 seats)

(339 guest rooms)

1) July 2025 (scheduled) 3)September 2028(scheduled) 4>22.000m 5>88.500m

6)14 stories(1 basements), 60m 7>Hotel & hotel condominium, digital aquarium, museum commercial facilities, etc. 8)Beriava Yokohama Hospitality Asset Tokutei Mokuteki Kaisha



65 FUJIFILM Business Innovation Japan Corp.

KA IMA CORPORATION FOLICATIONAL FOLINDATION IMASAKI GAKLIFN When complete

60.61 Linkage Terrace Project(*)

6) West tower: 13 stories(1 basement), 64m

East tower: 27 stories(1 basement), 100m

7) East tower: Offices, hotel, museum, shops.

West tower: school, etc.

8) Ken Corporation Ltd., SMFL MIRAI Partners Co., Ltd.,

(scheduled) East tower: February 2029(scheduled)

1)March 2026(scheduled) 3)West tower: August 2028

4>23,000m 5>West tower: 25,000m East tower: 130,000m

1)March 2008 2) April 2010

6>20 stories(1 basement), 100m 8) FUJIFILM Business Innovation Japan Corp.



66 Nissan Motor Co., Ltd., Global Headquarters CASBEE

1>January 2007 2>August 2009 4>10,000m 5>92.300m 6)22 stories(2 basements), 100m 7)Offices, galleries, etc 8)Nissan Motor Co.. Ltd



67 YOKOHAMA MITSUI BUILDING CASBEE

8) PD Minatomirai Special Purpose Co., Ltd. 8) Co-op Tokyo Jyutaku kyokyu Center, etc.

1)October 2009 2>March 2012 4>7.800m 5>90.200m 6)30 stories(2 basements), 153m 7) Offices, HARA Model Railway Museum, shops, etc. 8)Mitsui Fudosan Co., Ltd.



Yokohama Minato Mirai 21

41 M. M. MID SQUARE

1)May 2005 3)June 2007

6)31 storie(1 basement), 100m

7)Condominiums(total units: 650).

8)LAND Co., Ltd., ORIX Real Estate

shops, nursery school, cinema, etc.

4>10.000m 5>82.000m

MITSUI & CO., LTD

High-rise urban residential accommodation *8> is the operating body at the time of completion

32 BRANZ TOWER Minatomirai | 39 M. M. TOWERS

50 Pacific Royal Court Minatomirai

1>October 2014 3)February 2017

4>3,000m 5>26,500m

Ocean Tower

1>August 2005

shops, etc

3>November 2007

4\5,000m 5\45,600m

6) 29 stories(1 basement), 100m

7) Rental apartments (total units: 412),

8) DH Kaihatsu Minatomirai Co., Ltd.

6)29 stories(1 basement), 100m 7) Condominiums (total units: 228),

8)Tokyu Land Corporation

1)September 2000 3)October 2003 4)16,300m 5)116,200m

6) Three towers, 30 stories (1 basement). 100m 7)Condominiums(total units: 862),

shops, etc. 8) Mitsubishi Estate Co., Ltd., Maeda Corporation

6) 29 stories(1 basement), 100m

Rental apartments(total units: 415), shops, etc.

■Urban Tower

3) June 2008

4)5,000m

5>45.900m

1)February 2006

40 M. M. TOWERS FORESIS

1)November 2004 3)February 2008 4>20,600m 5>155,100m 6)Two towers. 30 stories(1 basement),

7) Condominiums (total units: 1,206) 8)Mitsubishi Estate Co., Ltd., Tokyu Corp.,

Mitsubishi Logistics Corp.

50 Brillia Grande Minatomirai

1)February 2005 3)November 2007 4\8.000m 5)73.700m 6) Two towers. 30 stories(1 basement), 100m 7) Condominiums (total units: 555), shops, etc.

Corporation, Tokyu Land Corporation, 59-B BLUE HARBOR TOWER Minatomirai

1)January 2015 3)March 2017 4>9,100m (including hotel, shops, etc.) 5>61,800m(including hotel, shops, etc.) 6)27 stories(1 basement), 98m 7) Condominiums (total units: 355), shops, etc. 8) Okada Building Inc. (Condominium seller KINTETSU REAL ESTATE Co., Ltd.,

5 Shinko District (41ha) 6-1 1 4 (10) 6-2 11-2 11-1 7 11-3 12 8 15) 14 9 16 17 13

1 Yokohama Maritime Disaster Prevention Base

2)Land facilities: April 1995

Marine facilities: March 1996 4>27,000m 5>13,300m 6)4 stories(1 basement) 7) Offices, training facilities,

maritime facilities, Japan Coast Guard Museum Yokohama, etc. 8) Japan Coast Guard



5>11.300m

6)3 stories, 18m

Constructed>1907-1911

7) Restaurants, shops, etc.

9>YOKOHAMA AKARENGA, Inc.

Renovation initiated June 1994 2) April 2002 4) 14,000 m

2 Aka-Renga Soko

8)Yokohama city

■Warehouse No.1(cultural, etc.) ■Warehouse No.2(commercial) **■Event Square** Area 6,500m 7)Outdoor event space 9>YOKOHAMA REDBRICK WAREHOUSE JOINTVENTURE

4 MARINE & WALK YOKOHAMA

1)October 2014 2)March 2016 4>7,100m 5>13,400m

6) 2 stories (partially 5 stories) (1 basement), 20m 7) Shops, wedding hall, etc.

9) Sumitomo Mitsui Trust Bank, Ltd.

6-1 SHINKO PIER CRUISE TERMINAL YOKOHAMA HAMMERHEAD 1) June 2018 2) October 2019 4) 17,400m 5) 30,290m

7) CIQ Hall, commercial facilities (HAMMERHEAD SHOP & RESTAURANT), Inter Continental Yokohama Pier 8(173 guest rooms). 8) SHINKO PIER CRUISE TERMINAL Co., Ltd.

5\6.000m

6)3 stories, 18m

Constructed 1908-1913

9)Yokohama Arts Foundation

multipurpose space, shops, etc.

7)Multipurpose hall,



9 Yokohama Shinkō Government Office Building

1>February 2021 2>May 2023 4>16,825m 5>48,235m 6>7 stories, 35m 7) Joint Government Building, parking, etc.
8) YOKOHAMA SHINKOU PARTNERS



10 DREAM DOOR YOKOHAMA HAMMERHEAD

1) January 2021 2) August 2021 7)Glamping facilities, cafes, walking trails, rest and observation decks, promenade deck, etc. 8)SOULPLANETCo., Ltd.

11-2 Audi Minato Mirai

1)October 2012 2)August 2013

4>4,500m 5>5,600m

training facility, etc.

8) Audi Japan Sales K.K.

4>20.000m 5>100.400m

6)6 stories(1 basement).

parking block(9 stories), 45m

7) Wholesale and retail outlets.

8)Yokohama Import Mart Inc.

cinema complex, offices.

conference rooms, etc.

Audi Japan K.K.

7)Showroom, maintenance

workshop, cafe, Audi shop,

12-14 Yokohama World Porters

1)December 1997 2)September 1999

6>4 stories, 20m



11-1 JICA Yokohama

1)November 2000 2)December 2002 6)8 stories(1 basement), 36m 7>JICA Plaza, training/lodging facilitie (108 rooms), libraries, Library of Emigration, etc. 8) Japan International

Cooperation Agency(JICA)



1>November 2010 2>September 2011 4>4,000m 5>10,000m 6>5 stories(1 basement), 26m 7) Exhibitions, hands-on attractions. dining facilities, museum shop

8)Ando Foundation, Nissin Foods Holdings

13 Yokohama International Seamen's Center 'Navios Yokohama"

4>4,300m 5>11,700m conference rooms, etc. 8) Japan Seamen's Welfare



11-3 Yokohama Minatomirai Manyo Club

1>March 2004 2)June 2005 4>4,100m 5>20,600m 6)8 stories, 31m

1>November 2012 2>November 2013

6>6 stories, 31m

restaurant, etc.

8>BP Co., Ltd.

7>Wedding hall, cafe,

4>4,000m²

5>7,200m²

7>Public baths, open air baths, relaxation space, banquet hall, about 60 guest rooms, etc. 8) Manyo Club Co., Ltd.



1>December 1997 2>October 1999 6)10 stories(1 basement), 44m 7>135 guest rooms, restaurants



(5) Yokohama Cosmo World

1)October 1997 2>March 1999 4>22.700m

(Including the Central District) 7) Amusement park, shops, etc. 8)Senvo Kogvo Co., Ltd.



16 ANNIVERSAIRE MINATOMIRAI YOKOHAMA 1)September 2012

2)February 2014 4)18,000m 5>15,500m 6>5 stories, 31m 7>Wedding hall, cafe, etc. 8) Anniversaire Co., Ltd.



Yokohama Station East District



68 Yokohama Shintoshi Building / Yokohama Sky

■Yokohama Shintoshi Building 1)October 1983 2)September 1985 4>18.000m 5>185.000m

6>10 stories(3 basements), 55m 7)Commercial facilities(Sogo Yokohama Department Store), Shintoshi Hall(994 seats), cultural facilities, bus terminal, etc.

8) Yokohama Shintoshi Center Inc. Yokohama Sky Building Co., Ltd. Yokohama Shintoshi Center Inc.

■Yokohama Sky 1)February 1994

4)7.600m 5>102,000m²

6)30 stories(3 basements), 132m 7) Commercial facilities (Marui. etc.). offices, YCAT, etc. 8) Yokohama Sky Building Co., Ltd.,



Concentration

Minato Mirai 21 District Area Management

Contribute to the Growth of Yokohama

General Incorporated Association Yokohama Minato Mirai 21 (YMM) was established in April 2009 by local landowners. building owners, facilities managers, etc. to conduct area management activities for maintaining and enhancing the appeal and value of the entire locale.

(143 committee members, March 2024)

By consolidating a wide range of functionality in the shape of business and commercial facilities, urban housing, corporate R&D (research and development) facilities, and large-scale facilities for attracting customers, area management activities are generating vitality and prosperity. Activities are currently being advanced in four programs, and various entities will implement a diverse range of initiatives geared to ensure that Minato Mirai continues to be an attractive area into the future.



Urban Development and Coordination Activities

Initiatives are advanced to enhance Minato Mirai's safety, security, convenience, and comfort. Moreover, adjustments for realizing attractive urban development are being advanced to ensure that the area remains responsive to the changing times.

Administration of the Basic Agreement on Town Development Under Minato Mirai 21

In Central blocks, based on the Basic Agreement on Town Development Under Minato Mirai 21 (see page 7), stakeholders discuss and coordinate efforts and ideas geared to promoting initiatives for realizing a more attractive and balanced district. To flexibly respond to various needs arising in line with the changing times and realize urban development with an eye to the future, various standards, guidelines, etc. are compiled to supplement the Basic Agreement.



Minato Mirai 21 District Joint Emergency Response Drill

Promotion of countermeasures against earthquakes and other disasters

The Disaster Prevention Area Management Promotion Committee was created as an organization where regional businesses can cooperate together, with facilities within Minato Mirai 21 working together to protect and preserve each other and realize a district that is stronger and more reassured in the face of natural disasters. It has included such undertakings as enhancing the information communication network and promoting plans to help those unable to immediately return home after a disaster.

■ Urban Reconstruction Safety Establishment Plan

Based on the Act on Special Measures Concerning Urban Reconstruction, the Urban Reconstruction Safety Establishment Plan, which compiles the findings of the Disaster Prevention Area Management Promotion Committee, has been prepared. This provides a template for advancing initiatives that are geared toward securing the safety of district residents in the event of a disaster.





Goals of the Urban Reconstruction Safety Establishment

(Registered facilities as of March 2024: 32) Minato Mirai 21

■ Registration System for Temporary Stay

stay facilities for people who are unable to get home.

Facilities for People Unable to Get Home

When the Great East Japan Earthquake occurred (March 11,

2011), many people were unable to get home. In light of this

experience, businesses in Minato Mirai 21 are connecting and

collaborating to create a unique system for registering temporary

A guide has been created in four languages that explains the sequence of events from the occurrence of an earthquake to getting back home (and including a map of temporary stay facilities for people unable to return home), with the intention of keeping visitors and people working in Minato Mirai 21 from panicking in the case of an emergency.



日みなとみらい2

Public Spaces and Urban Design Initiatives

Public spaces in Minato Mirai 21 such as parks, green areas, common spaces, and activity floors, are used to operate open cafes, food trucks, etc. and various events and demonstrations geared to building community formation and bringing life and energy to the area.

Event of a Disaster



Open cafe (MARK IS minatomirai) Food truck (Minatomirai Center Building)

Environmental Measure Activities

A diverse and wide range of activities, both hard and soft, are implemented to address various environmental issues including global warming, the formation of a recycling-oriented society, and biodiversity. Also, cutting-edge technologies are utilized in promoting initiatives for realizing a smart urban environment aimed at constructing the traffic environment and enhancing the quality of activities.

Carbon Neutral Initiatives

Minato Mirai was selected as a "Carbon Neutral Pilot District" by the Ministry of the Environment in April 2022. Making Minato Mirai an urban decarbonization model based on cooperation between the public and private sectors aims to achieve net zero CO2 emissions from electricity consumption in the consumer sector by 2030. To realize this target, various measures including the

introduction of renewable energy sources inside and outside of the area, and the promotion of energy management, and the reduction and utilization of wastes, are advanced in a joint effort with local businesses.



Initiatives for Improving the Water Environment

As initiatives related to improving the water environment and biodiversity in water-access areas, aquatic biological research, water quality surveys, and the like are conducted in Kishamichi Promenade. Survey activities and conditions in the sea are introduced on a website. By collaborating with the water environment initiatives being conducted in Rinko Park, Takashima Suisaisen Park, etc., it is intended to deploy strategies over the entire district.





Biological observation survey Water quality, etc. measurements

"Greenery and Flowers" Promotion Initiatives

In addition to a year-round "greenery and flowers" campaign in Sakuragicho Station Square, initiatives are conducted in collaboration with "Garden Necklace Yokohama", while tree nameplates are established and managed inside the district. Moreover, by planting more "greenery and flowers" in public spaces and common spaces that attract a lot of pedestrians, efforts are being made to add more color to Minato Mirai 21 district.



Tree planting in Sakuragicho Station Square

Promotion of a smart city

In 2019, Minato Mirai 21 was designated as a key business promotion project under the Ministry of Land, Infrastructure, Transport, and Tourism's Smart City Model Program. Efforts to realize a smart city are being implemented by striving for carbon neutrality and building a smart urban environment over the entire district.

■ Promotion of Rapid Establishment of 5G Network

Efforts are underway to promptly establish a 5G network as the platform for supporting the smart city.

Movement inside and outside the district -Movement within the district -

Living in the future transport environment



Promotion of smart mobility

We have created the Smart Mobility Consideration Committee, formed of companies from within Minato Mirai 21 and those involved in transportation, and are involved in activities to improve the circulation of traffic inside the city and increase access to the surrounding areas.

Personal Mobility Demonstration Experiments

Demonstration experiments have been implemented to verify personal mobility sharing, etc. as a means of providing smooth mobility for people traveling over short distances.





Electric scooter sharing service

Sightseeing tour

Cultural and Promotional Activities

In addition to advertising conditions and activities in Minato Mirai 21 district inside and outside of the district, efforts are made to generate bustle and boost the district's image and appeal.

Strategy for city tourism and MICE

A variety of new undertakings and strategies were initiated in 2021, with the goal of establishing a global city of tourism and MICE capable of creating a new sustainable future with Yokohama as the gateway. This has led to undertakings to meet with the varied purposes for which people come to the district, including branding, enhancing the communication of information about Minato Mirai 21, addition of further MICE functionality, and the development of content.

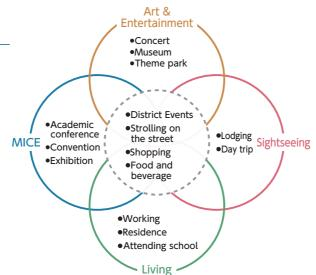
■ Music Port YOKOHAMA

Minato Mirai 21 has a large-scale music arena, alongside many other high-quality music halls. We have established the "Music Port YOKOHAMA Committee", comprised of those working with these facilities and companies in the music industry, and which is now working toward realizing a city of music in "Music Port YOKOHAMA".

Art & Museum City

Promotion of Area Management

Minato Mirai 21 has a diverse range of high-quality art galleries and museums. Representatives from such facilities gather to discuss and implement promotions and measures for improving access geared to branding Minato Mirai 21 as an "intelligent district of new 'knowledge' and 'insights'".







Music Port YOKOHAMA MINATO MIRAI STREET MUSIC

Art & Museum tour map

District Vitalization Activities

By promoting mutual exchanges between local stakeholders, efforts are made to create new networks and vitalize corporate activities in Minato Mirai 21. Also, we aim to enhance the local value and vitality by strengthening links between the district's numerous R&D facilities and thereby encouraging open innovation.

Promotion of open innovation

We are promoting a technological revolution in Minato Mirai 21, seeking to move beyond the boundaries between organizations and widely share cumulative knowledge and technology during the development of new technologies and products.

Innovation Creation by Yokohama Future Organization

The Yokohama Future Organization was established in 2021 as a collaboration between industry, academia, and government, seeking to bring innovation to Yokohama, with the participation of many companies from within the district. Its activities got underway in that same year. Through this organization, we are promoting a variety of activities for players from both inside and outside Minato Mirai 21.

YOXO FESTIVAL

By staging district-wide events that allow visitors to directly experience new technologies and services by companies, universities, etc., the entire community joins in promoting innovation and boosting recognition of Minato Mirai 21 as Yokohama's business area.





Automated driving demonstration experiment (MACNICA, Inc. automated driving vehicles)

YOXO FESTIVA

	Start of work /	completi	on / opening of facilities etc. ● Major events ● (*)Provisional name
	1965	Mar.	Yokohama Exotic Showcase (YES '89) held (through October)
Feb.	City of Yokohama announces Redevelopment Plan, one of six major projects		Yokohama Maritime Museum (now Yokohama Port Museum) opens
	1978		Part of Rinko Park opens
Nov.	Planning and Investigatory Committee for the Overall Improvement of Yokohama		Bijutsunohiroba (Art Square) opens
	Coastal City Center established. Chairman: Yoshinosuke Yasoshima		Yokohama Minatomirai Railway Company established
	1979	May	Decision made to use "Minato Mirai" for all street and home addresses in Minato Mirai 21 Central District
Dec.	Planning and Investigatory Committee reports its basic plan	Oct.	Urban plan for Minato Mirai 21 Central District adopted
	1980	Nov.	Yokohama Museum of Art opens (work initiated:1985)
Mar.	Decision made to relocate Mitsubishi Heavy Industries, Ltd.'s Yokohama shipyard		1990
	1981	Apr.	Yokohama Minatomirai Railway Company licensed to operate Minatomirai Line
July	Interim report on the Master Plan for the Overall Improvement of Yokohama Coastal City Center announced		1991
	Project Promotion Committee headquarters established	July	PACIFICO Yokohama (Pacific Convention Plaza Yokohama) opens
Oct.	Project officially named Minato Mirai 21	Aug.	Inter Continental Yokohama Grand opens
	1983		International Tropical Timber Organization (ITTO) locates its headquarters in PACIFICO Yokohama
Feb.	Urban plan including land readjustment adopted	Oct.	PACIFICO Yokohama Exhibition Hall opens
Mar.	Mitsubishi Heavy Industries, Ltd.'s Yokohama shipyard relocated	Nov.	Minato Mirai Pukari-sanbashi Pier completed
Aug.	Decision made to bring sailing ship Nippon-maru to Yokohama		World Teleport Association's 7th general meeting (Teleport Yokohama '91) held
Nov.	Transport Minister authorizes public water land reclamation		1992
	Construction Minister authorizes land readjustment for 35.1 ha	Feb.	The Regional Network of Local Authorities for the Management of Human Settlement (now CITYNET Yokohama Project Office) (CITYNET)'s offices open in
	Work begins on Yokohama Minato Mirai 21 project		PACIFICO Yokohama's Yokohama International Organizations Center
	1984	May	Metropolitan Expressway's Minatomirai Ramp opens for both directions
Feb.	Cornerstone-laying ceremony for Minato Mirai 21 land reclamation		1993
July	Yokohama Minato Mirai 21 Corporation established (dissolved March2009)	Feb.	National government approves Yokohama Business Core City Basic Concept
,	1985	June	Cable City Yokohama established (dissolved March 2015)
Apr.	Part of Nippon-maru Memorial Park opens	July	The Landmark Tower Yokohama opens
	Sailing ship Nippon-maru opens to public		Minato Mirai-odori 1go Footbridge opens
Sep.	Yokohama Shintoshi Building (SOGO YOKOHAMA) opens	Sep.	The Bank of Yokohama Head Office Building opens
٠٠١	1986		Yokohama Royal Park Hotel Nikko (now Yokohama Royal Park Hotel) opens
Oct.	Minato Mirai 21 District Heating and Cooling Co., Ltd. Established		1994
0 00.	1987	Apr.	Kokusai-bashi Bridge (Kokusai-odori Boulevard) opens
June	Pacific Convention Plaza Yokohama Corporation established		National Convention Hall of Yokohama opens
Aug.	Completion of reclamation in Central District Construction Zone No.1 (43 ha) authorized	June	Mitsubishi Juko Yokohama Building opens
7 105.	1988	Dec.	Bay Shore Route of Metropolitan Expressway opens between Haneda and Yokohama Bay Bridge
			1995
Apr.	Part of land specified under Minato Mirai 21 Central District land readjustment plan (63.4 ha) provisionally allocated	Apr.	Yokohama Marine Disaster Prevention Complex completed
July	Minato Mirai 21 Basic Agreement on Town Development concluded	A	Reclamation in Shinko District (Ichimonji) authorized (license obtained in 1988)
July	1989	Aug.	Minato Mirai 21 District holds first joint disaster-preparedness drill
Feb.	Sakuragicho Station Square opens	la s	1996
Mar.	Minato Mirai 21 District Heating and Cooling Center plant completed	Jan.	Keiyu Hospital opens
vicii.	Moving walkway completed	Sep.	Yokohama Sky opens Completion of reclamation in former Takachima Vard Dictrict Mehinko Bool area) authorized (license obtained in 1994)
		Nov.	Completion of reclamation in former Takashima Yard District (Yohinko-Pool area) authorized (license obtained in 1994)

7

	1997
Apr.	City plan for Shinko District adopted
	Yokohama Sakuragi Post Office opens
June	Minato Mirai 21 District Heating and Cooling Plant 2 completed
July	Queen's Square Yokohama opens
	Nisseki Yokohama Building opens
	Whole of Minato Mirai-odori Boulevard opens, including temporary two lane zone
	Kishamichi Promenade opens
Aug.	The Pan Pacific Hotel Yokohama (now Yokohama Bay Hotel Tokyu) opens
	1998
Mar.	Completion of reclamation in Shinko District (between breakwaters) authorized (license obtained in 1996)
June	Yokohama Minato Mirai Hall opens (Small Hall opens in February)
	1999
Mar.	Yokohama Cosmo World officially opens
May	Yokohama Media Tower opens. (Telecommunications Towers opens in October)
Sep.	Shinko District opens
	Yokohama World Porters opens
	Unga Park opens
	Part of Aka-Renga Park opens
Oct.	Yokohama International Seamen's Center "Navios Yokohama" opens
Nov.	Grand Mall Park opens
Dec.	
	Shinko Circle Walk opens
	Shinko Circle Walk opens 2000
Mar.	
	2000
Mar.	2000 Kanagawa Prefectural Police Minatomirai Koban opens
Mar.	2000 Kanagawa Prefectural Police Minatomirai Koban opens Cross Gate opens
Mar.	2000 Kanagawa Prefectural Police Minatomirai Koban opens Cross Gate opens Yokohama Sakuragicho Washington Hotel opens
Mar. Oct.	2000 Kanagawa Prefectural Police Minatomirai Koban opens Cross Gate opens Yokohama Sakuragicho Washington Hotel opens 2001
Mar. Oct.	2000 Kanagawa Prefectural Police Minatomirai Koban opens Cross Gate opens Yokohama Sakuragicho Washington Hotel opens 2001 Shinko Park (now CUPNOODLES MUSEUM PARK) opens
Mar. Oct. Apr. July	2000 Kanagawa Prefectural Police Minatomirai Koban opens Cross Gate opens Yokohama Sakuragicho Washington Hotel opens 2001 Shinko Park (now CUPNOODLES MUSEUM PARK) opens PACIFICO Yokohama's exhibition halls expanded
Mar. Oct. Apr. July	2000 Kanagawa Prefectural Police Minatomirai Koban opens Cross Gate opens Yokohama Sakuragicho Washington Hotel opens 2001 Shinko Park (now CUPNOODLES MUSEUM PARK) opens PACIFICO Yokohama's exhibition halls expanded The First Yokohama Triennale held.
Mar. Oct. Apr. July Sep.	2000 Kanagawa Prefectural Police Minatomirai Koban opens Cross Gate opens Yokohama Sakuragicho Washington Hotel opens 2001 Shinko Park (now CUPNOODLES MUSEUM PARK) opens PACIFICO Yokohama's exhibition halls expanded The First Yokohama Triennale held. 2002
Mar. Oct. Apr. July Sep.	2000 Kanagawa Prefectural Police Minatomirai Koban opens Cross Gate opens Yokohama Sakuragicho Washington Hotel opens 2001 Shinko Park (now CUPNOODLES MUSEUM PARK) opens PACIFICO Yokohama's exhibition halls expanded The First Yokohama Triennale held. 2002 Yamashita Rinko Line Promenade opens
Mar. Oct. Apr. July Sep. Mar.	2000 Kanagawa Prefectural Police Minatomirai Koban opens Cross Gate opens Yokohama Sakuragicho Washington Hotel opens 2001 Shinko Park (now CUPNOODLES MUSEUM PARK) opens PACIFICO Yokohama's exhibition halls expanded The First Yokohama Triennale held. 2002 Yamashita Rinko Line Promenade opens Pedestrian Square in front of Sakuragicho Station completed
Mar. Oct. Apr. July Sep. Mar.	2000 Kanagawa Prefectural Police Minatomirai Koban opens Cross Gate opens Yokohama Sakuragicho Washington Hotel opens 2001 Shinko Park (now CUPNOODLES MUSEUM PARK) opens PACIFICO Yokohama's exhibition halls expanded The First Yokohama Triennale held. 2002 Yamashita Rinko Line Promenade opens Pedestrian Square in front of Sakuragicho Station completed Yokohama Aka-Renga Soko and Aka-Renga Park open
Mar. Oct. Apr. July Sep. Mar. Apr. Apr.	Xanagawa Prefectural Police Minatomirai Koban opens Cross Gate opens Yokohama Sakuragicho Washington Hotel opens 2001 Shinko Park (now CUPNOODLES MUSEUM PARK) opens PACIFICO Yokohama's exhibition halls expanded The First Yokohama Triennale held. 2002 Yamashita Rinko Line Promenade opens Pedestrian Square in front of Sakuragicho Station completed Yokohama Aka-Renga Soko and Aka-Renga Park open Yokohama hosts 2002 FIFA World Cup (International Media Center established)
Mar. Oct. Apr. July Sep. Mar. Apr. Apr.	Xanagawa Prefectural Police Minatomirai Koban opens Cross Gate opens Yokohama Sakuragicho Washington Hotel opens 2001 Shinko Park (now CUPNOODLES MUSEUM PARK) opens PACIFICO Yokohama's exhibition halls expanded The First Yokohama Triennale held. 2002 Yamashita Rinko Line Promenade opens Pedestrian Square in front of Sakuragicho Station completed Yokohama Aka-Renga Soko and Aka-Renga Park open Yokohama hosts 2002 FIFA World Cup (International Media Center established) JICA Yokohama opens
Mar. Oct. Apr. July Sep. Mar. Apr. May Dec.	Xanagawa Prefectural Police Minatomirai Koban opens Cross Gate opens Yokohama Sakuragicho Washington Hotel opens 2001 Shinko Park (now CUPNOODLES MUSEUM PARK) opens PACIFICO Yokohama's exhibition halls expanded The First Yokohama Triennale held. 2002 Yamashita Rinko Line Promenade opens Pedestrian Square in front of Sakuragicho Station completed Yokohama Aka-Renga Soko and Aka-Renga Park open Yokohama hosts 2002 FIFA World Cup (International Media Center established) JICA Yokohama opens
Mar. Oct. Apr. July Sep. Mar. Apr. Apr. Sep.	Xanagawa Prefectural Police Minatomirai Koban opens Cross Gate opens Yokohama Sakuragicho Washington Hotel opens 2001 Shinko Park (now CUPNOODLES MUSEUM PARK) opens PACIFICO Yokohama's exhibition halls expanded The First Yokohama Triennale held. 2002 Yamashita Rinko Line Promenade opens Pedestrian Square in front of Sakuragicho Station completed Yokohama Aka-Renga Soko and Aka-Renga Park open Yokohama hosts 2002 FIFA World Cup (International Media Center established) JICA Yokohama opens 2003 Modification of land readjustment plan authorized (expanded to 101.8ha)
Mar. Oct. Apr. July Sep. Mar. Apr. Apr. Sep.	Kanagawa Prefectural Police Minatomirai Koban opens Cross Gate opens Yokohama Sakuragicho Washington Hotel opens 2001 Shinko Park (now CUPNOODLES MUSEUM PARK) opens PACIFICO Yokohama's exhibition halls expanded The First Yokohama Triennale held. 2002 Yamashita Rinko Line Promenade opens Pedestrian Square in front of Sakuragicho Station completed Yokohama Aka-Renga Soko and Aka-Renga Park open Yokohama hosts 2002 FIFA World Cup (International Media Center established) JICA Yokohama opens 2003 Modification of land readjustment plan authorized (expanded to 101.8ha) M. M. TOWERS completed

(ordinance for encouraging companies to set up business in the area) takes effect Leaf Minatomirai opens Sep. Minato Mirai Business Square opens 2005 June Yokohama Minatomirai Manyo Club opens Shinko Central Park opens Nov. 25th National Convention for the Development of an Abundantly Productive Sea h 2006 June Land readjustment replotting announced 2007 Feb. Keihin Port Office, Kanto Regional Development Bureau, Ministry of Land Infrastructure, Transport and Tourism completed July Takashima-Chuo Park opens Nov. Brillia Grande Minatomirai completed Dec. MM Park Building opens 2008 Feb. M. M. TOWERS FORESIS completed Apr. Implementation of Minato Mirai 21 Central District Landscape Plan and Urban Landscape Conference Zone May The Fourth Tokyo International Conference on African Development (TICAD IV) h June Pacific Royal Court Minatomirai completed Aug. Takashima 2-chome Pedestrian Bridge opens Oct. Shincron Head Office opens Dec. Minato Mirai-hashi Bridge (Kokusai-odori Boulevard) opens 2009 Feb. General Incorporated Association Yokohama Minato Mirai 21 re-establish Apr. Nippon-maru Memorial Park reopens	Mar.	FUJISOFT ABC Building (now FUJISOFT Building) opens
Specially Designated for Corporate Business Investment in the City of Yokohama (ordinance for recoveraging companies to set up business in the area) takes effect Leaf Minatomirai opens Sep. Minato Mirai Business Square opens 2005 June Yokohama Minatomirai Manyo Club opens Shinko Central Park opens Nov. 25th National Convention for the Development of an Abundantly Productive Sea has 2006 June Land readjustment replotting announced 2007 Feb. Ikehin Port Office, Kanto Regional Development Bureau, Ministry of Land Infrastructure, Transport and Tourism completed July Takashima-Chuo Park opens Nov. Brillia Grande Minatomirai completed Dec. MM Park Building opens 2008 Feb. M. M. TOWERS FORESIS completed Apr. Implementation of Minato Mirai 21 Central District Landscape Plan and Urban Landscape Conference Zone May The Fourth Tokyo International Conference on African Development (TICAD II) in June Pacific Royal Court Minatomirai completed Aug. Takashima 2-chome Pedestrian Bridge opens Oct. Shincron Head Office opens Dec. Minato Mirai-hashi Bridge (Kokusai-odori Boulevard) opens 2009 Feb. General Incorporated Association Yokohama Minato Mirai 21 re-establish Apr. Nippon-maru Memorial Park reopens DPO V150150th Anniversary of Opening of the Port of Yokohama held (through Septem Water Promenade opens Aug. Nissan Motor Co., Ltd., Global Headquarters opens Dec. Yokohama Blue Avenue opens 2010 Jan. Implementation of Minato Mirai 21 Shinko District Landscape Plan and Urban Landscape Conference Zone		Kenminkyosai Plaza Building opens
Sep. Minato Mirai Business Square opens 2005 June Yokohama Minatomirai Manyo Club opens Shinko Central Park opens Nov. 25th National Convention for the Development of an Abundantly Productive Sea h 2006 June Land readjustment replotting announced 2007 Feb. Keihin Port Office, Kanto Regional Development Bureau, Ministry of Land Infrastructure, Transport and Tourism completed June M. M. MID SQUARE completed July Takashirna-Chuo Park opens Nov. Brillia Grande Minatomirai completed Dec. MM Park Building opens 2008 Feb. M. M. TOWERS FORESIS completed Apr. Implementation of Minato Mirai 21 Central District Landscape Plan and Urban Landscape Conference Zone May The Fourth Tokyo International Conference on African Development (TICAD II) h June Pacific Royal Court Minatomirai completed Aug. Takashima 2-chome Pedestrian Bridge opens Oct. Shincron Head Office opens Dec. Minato Mirai-hashi Bridge (Kokusai-odori Boulevard) opens 2009 Feb. General Incorporated Association Yokohama Minato Mirai 21 re-establish Apr. Nippon-maru Memorial Park reopens EXPO Y150:150th Anniversary of Opening of the Port of Yokohama held (through Septem University) June Zou-no-hana Park opens July Umi-Festa Yokohama held Hamamirai Walk opens Water Promenade opens Aug. Nissan Motor Co., Ltd., Global Headquarters opens Dec. Yokohama Blue Avenue opens 2010 Jan. Implementation of Minato Mirai 21 Shinko District Landscape Plan and Urban Landscape Conference Zone	Apr.	Ordinance Concerning Special Assistance Offered to Businesses in Districts Specially Designated for Corporate Business Investment in the City of Yokohama (ordinance for encouraging companies to set up business in the area) takes effect
2005 June Yokohama Minatomirai Manyo Club opens Shinko Central Park opens Nov. 25th National Convention for the Development of an Abundantly Productive Sea h 2006 June Land readjustment replotting announced 2007 Feb. Keihin Port Office, Kanto Regional Development Bureau, Ministry of Land Infrastructure, Transport and Tourism completed June M. M. MID SQUARE completed July Takashima-Chuo Park opens Nov. Brillia Grande Minatomirai completed Dec. MM Park Building opens 2008 Feb. M. M. TOWERS FORESIS completed Apr. Implementation of Minato Mirai 21 Central District Landscape Plan and Urban Landscape Conference Zone May The Fourth Tokyo International Conference on African Development (TICAD IV) h June Pacific Royal Court Minatomirai completed Aug. Takashima 2-chome Pedestrian Bridge opens Oct. Shincron Head Office opens Dec. Minato Mirai-hashi Bridge (Kokusai-odori Boulevard) opens 2009 Feb. General Incorporated Association Yokohama Minato Mirai 21 re-establish Apr. Nippon-maru Memorial Park reopens EXPO Y150:150th Anniversary of Opening of the Port of Yokohama held (through Septem June Zou-no-hana Park opens Umi-Festa Yokohama held Hamamirai Walk opens Water Promenade opens Aug. Nissan Motor Co., Ltd., Global Headquarters opens Dec. Yokohama Blue Avenue opens 2010 Jan. Implementation of Minato Mirai 21 Shinko District Landscape Plan and Urban Landscape Conference Zone		Leaf Minatomirai opens
June Yokohama Minatomirai Manyo Club opens Shinko Central Park opens Nov. 25th National Convention for the Development of an Abundantly Productive Sea h 2006 June Land readjustment replotting announced 2007 Feb. Keihin Port Office, Kanto Regional Development Bureau, Ministry of Land Infrastructure, Transport and Tourism completed June M. M. MID SQUARE completed July Takashima-Chuo Park opens Nov. Brillia Grande Minatomirai completed Dec. MM Park Building opens 2008 Feb. M. M. TOWERS FORESIS completed Apr. Implementation of Minatomirai 21 Central District Landscape Plan and Urban Landscape Conference Zone May The Fourth Tokyo International Conference on African Development (TICAD IV) h June Pacific Royal Court Minatomirai completed Aug. Takashima 2-chome Pedestrian Bridge opens Oct. Shincron Head Office opens Dec. Minato Mirai-hashi Bridge (Kokusai-odori Boulevard) opens 2009 Feb. General Incorporated Association Yokohama Minato Mirai 21 re-establish Apr. Nippon-maru Memorial Park reopens EXPO Y150:150th Anniversary of Opening of the Port of Yokohama held (through Septem June Zou-no-hana Park opens Vater Promenade opens Aug. Nissan Motor Co., Ltd., Global Headquarters opens Dec. Yokohama Blue Avenue opens 2010 Jan. Implementation of Minato Mirai 21 Shinko District Landscape Plan and Urban Landscape Conference Zone	Sep.	Minato Mirai Business Square opens
Shinko Central Park opens Nov. 25th National Convention for the Development of an Abundantiy Productive Sea h 2006 June Land readjustment replotting announced 2007 Feb. Keihin Port Office, Kanto Regional Development Bureau, Ministry of Landinfastructure, Transport and Tourism completed June M. M. MID SQUARE completed July Takashima-Chuo Park opens Nov. Brillia Grande Minatomirai completed Dec. MM Park Building opens 2008 Feb. M. M. TOWERS FORESIS completed Apr. Implementation of Minato Mirai 21 Central District Landscape Plan and Urban Landscape Conference Zone May The Fourth Tokyo International Conference on African Development (TICAD II) in Pacific Royal Court Minatomirai completed Aug. Takashima 2-chome Pedestrian Bridge opens Oct. Shincron Head Office opens Dec. Minato Mirai-hashi Bridge (Kokusai-odori Boulevard) opens 2009 Feb. General Incorporated Association Yokohama Minato Mirai 21 re-establish Apr. Nippon-maru Memorial Park reopens EVPO Y150:150th Amiversary of Opening of the Port of Yokohama held (through Septem June Zou-no-hana Park opens Umi-Festa Yokohama held Hamamirai Walk opens Water Promenade opens Aug. Nissan Motor Co., Ltd., Global Headquarters opens Dec. Yokohama Blue Avenue opens 2010 Jan. Implementation of Minato Mirai 21 Shinko District Landscape Plan and Urban Landscape Conference Zone		2005
Nov. 25th National Convention for the Development of an Abundantly Productive Sea h 2006 June Land readjustment replotting announced 2007 Feb. Keihin Port Office, Kanto Regional Development Bureau, Ministry of Landinfastructure, Transport and Tourism completed June M. M. MID SQUARE completed July Takashima-Chuo Park opens Nov. Brillia Grande Minatomirai completed Dec. MM Park Building opens 2008 Feb. M. M. TOWERS FORESIS completed Apr. Implementation of Minato Mirai 21 Central District Landscape Plan and Urban Landscape Conference Zone May The Fourth Tokyo International Conference on African Development (TICAD IV) h June Pacific Royal Court Minatomirai completed Aug. Takashima 2-chome Pedestrian Bridge opens Oct. Shincron Head Office opens Dec. Minato Mirai-hashi Bridge (Kokusai-odori Boulevard) opens 2009 Feb. General Incorporated Association Yokohama Minato Mirai 21 re-establish Apr. Nippon-maru Memorial Park reopens EXPO Y150150th Anniversary of Opening of the Port of Yokohama held (through Septem July Umi-Festa Yokohama held Hamamirai Walk opens Water Promenade opens Aug. Nissan Motor Co., Ltd., Global Headquarters opens Dec. Yokohama Blue Avenue opens 2010 Jan. Implementation of Minato Mirai 21 Shinko District Landscape Plan and Urban Landscape Conference Zone	June	Yokohama Minatomirai Manyo Club opens
June Land readjustment replotting announced 2007 Feb. Keihin Port Office, Kanto Regional Development Bureau, Ministry of Land Infrastructure, Transport and Tourism completed June M. M. MID SQUARE completed July Takashima-Chuo Park opens Nov. Brillia Grande Minatomirai completed Dec. MM Park Building opens 2008 Feb. M. M. TOWERS FORESIS completed Apr. Implementation of Minato Mirai 21 Central District Landscape Plan and Urban Landscape Conference on African Development (TICAD II) h June Pacific Royal Court Minatomirai completed Aug. Takashima 2-chome Pedestrian Bridge opens Oct. Shincron Head Office opens Dec. Minato Mirai-hashi Bridge (Kokusai-odori Boulevard) opens 2009 Feb. General Incorporated Association Yokohama Minato Mirai 21 re-establish Apr. Nippon-maru Memorial Park reopens EXPO Y150:150th Anniversary of Opening of the Port of Yokohama held (through Septem) June Zou-no-hana Park opens July Umi-Festa Yokohama held Hamamirai Walk opens Water Promenade opens Aug. Nissan Motor Co., Ltd., Global Headquarters opens Dec. Yokohama Blue Avenue opens 2010 Jan. Implementation of Minato Mirai 21 Shinko District Landscape Plan and Urban Landscape Conference Zone		Shinko Central Park opens
June Land readjustment replotting announced 2007 Feb. Keihin Port Office, Kanto Regional Development Bureau, Ministry of Land Infrastructure, Transport and Tourism completed July Takashima-Chuo Park opens Nov. Brillia Grande Minatomirai completed Dec. MM Park Building opens 2008 Feb. M. M. TOWERS FORESIS completed Apr. Implementation of Minato Mirai 21 Central District Landscape Plan and Urban Landscape Conference African Development (TICAD II) in Pacific Royal Court Minatomirai completed Aug. Takashima 2-chome Pedestrian Bridge opens Oct. Shincron Head Office opens Dec. Minato Mirai-hashi Bridge (Kokusai-odori Boulevard) opens 2009 Feb. General Incorporated Association Yokohama Minato Mirai 21 re-establish Apr. Nippon-maru Memorial Park reopens EXPO Y150:150th Anniversary of Opening of the Port of Yokohama held (through Septem Vater Promenade opens July Umi-Festa Yokohama held Hamamirai Walk opens Water Promenade opens Aug. Nissan Motor Co., Ltd., Global Headquarters opens Dec. Yokohama Blue Avenue opens 2010 Jan. Implementation of Minato Mirai 21 Shinko District Landscape Plan and Urban Landscape Conference Zone	Nov.	25th National Convention for the Development of an Abundantly Productive Sea hel
Feb. Keihin Port Office, Kanto Regional Development Bureau, Ministry of Land Infrastructure, Transport and Tourism completed July M. M. MID SQUARE completed July Takashima-Chuo Park opens Nov. Brillia Grande Minatomirai completed Dec. MM Park Building opens 2008 Feb. M. M. TOWERS FORESIS completed Apr. Implementation of Minato Mirai 21 Central District Landscape Plan and Urban Landscape Conference and Urban Landscape Conference Aug. Takashima 2-chome Pedestrian Bridge opens Oct. Shincron Head Office opens Dec. Minato Mirai-hashi Bridge (Kokusai-odori Boulevard) opens 2009 Feb. General Incorporated Association Yokohama Minato Mirai 21 re-establish Apr. Nippon-maru Memorial Park reopens EXPO Y150:150th Anniversary of Opening of the Port of Yokohama held (through Septem) June Zou-no-hana Park opens July Umi-Festa Yokohama held Hamamirai Walk opens Water Promenade opens Aug. Nissan Motor Co., Ltd., Global Headquarters opens Dec. Yokohama Blue Avenue opens 2010 Jan. Implementation of Minato Mirai 21 Shinko District Landscape Plan and Urban Landscape Conference Zone		2006
Feb. Keihin Port Office, Kanto Regional Development Bureau, Ministry of Land Infrastructure, Transport and Tourism completed June M. M. MID SQUARE completed July Takashima-Chuo Park opens Nov. Brillia Grande Minatomirai completed Dec. MM Park Building opens 2008 Feb. M. M. TOWERS FORESIS completed Apr. Implementation of Minato Mirai 21 Central District Landscape Plan and Urban Landscape Conference Zone May The Fourth Tokyo International Conference on African Development (TICAD II) h June Pacific Royal Court Minatomirai completed Aug. Takashima 2-chome Pedestrian Bridge opens Oct. Shincron Head Office opens Dec. Minato Mirai-hashi Bridge (Kokusai-odori Boulevard) opens 2009 Feb. General Incorporated Association Yokohama Minato Mirai 21 re-establish Apr. Nippon-maru Memorial Park reopens EXPO Y150:150th Anniversary of Opening of the Port of Yokohama held (through Septem) June Zou-no-hana Park opens July Umi-Festa Yokohama held Hamamirai Walk opens Water Promenade opens Aug. Nissan Motor Co., Ltd., Global Headquarters opens Dec. Yokohama Blue Avenue opens 2010 Jan. Implementation of Minato Mirai 21 Shinko District Landscape Plan and Urban Landscape Conference Zone	June	Land readjustment replotting announced
Infrastructure, Transport and Tourism completed June M. M. MID SQUARE completed July Takashima-Chuo Park opens Nov. Brillia Grande Minatomirai completed Dec. MM Park Building opens 2008 Feb. M. M. TOWERS FORESIS completed Apr. Implementation of Minato Mirai 21 Central District Landscape Plan and Urban Landscape Conference Zone May The Fourth Tokyo International Conference on African Development (TICAD IV) h June Pacific Royal Court Minatomirai completed Aug. Takashima 2-chome Pedestrian Bridge opens Oct. Shincron Head Office opens Dec. Minato Mirai-hashi Bridge (Kokusai-odori Boulevard) opens 2009 Feb. General Incorporated Association Yokohama Minato Mirai 21 re-establish Apr. Nippon-maru Memorial Park reopens EXPO Y150:150th Anniversary of Opening of the Port of Yokohama held (through Septem) June Zou-no-hana Park opens July Umi-Festa Yokohama held Hamamirai Walk opens Water Promenade opens Aug. Nissan Motor Co., Ltd., Global Headquarters opens Dec. Yokohama Blue Avenue opens 2010 Jan. Implementation of Minato Mirai 21 Shinko District Landscape Plan and Urban Landscape Conference Zone		2007
July Takashima-Chuo Park opens Nov. Brillia Grande Minatomirai completed Dec. MM Park Building opens 2008 Feb. M. M. TOWERS FORESIS completed Apr. Implementation of Minato Mirai 21 Central District Landscape Plan and Urban Landscape Conference Zone May The Fourth Tokyo International Conference on African Development (TICAD II) h June Pacific Royal Court Minatomirai completed Aug. Takashima 2-chome Pedestrian Bridge opens Oct. Shincron Head Office opens Dec. Minato Mirai-hashi Bridge (Kokusai-odori Boulevard) opens 2009 Feb. General Incorporated Association Yokohama Minato Mirai 21 re-establish Apr. Nippon-maru Memorial Park reopens EXPO Y150:150th Anniversary of Opening of the Port of Yokohama held (through Septem) July Umi-Festa Yokohama held Hamamirai Walk opens Water Promenade opens Aug. Nissan Motor Co., Ltd., Global Headquarters opens Dec. Yokohama Blue Avenue opens 2010 Jan. Implementation of Minato Mirai 21 Shinko District Landscape Plan and Urban Landscape Conference Zone	Feb.	Keihin Port Office, Kanto Regional Development Bureau, Ministry of Land, Infrastructure, Transport and Tourism completed
Nov. Brillia Grande Minatomirai completed Dec. MM Park Building opens 2008 Feb. M. M. TOWERS FORESIS completed Apr. Implementation of Minato Mirai 21 Central District Landscape Plan and Urban Landscape Conference Zone May The Fourth Tokyo International Conference on African Development (TICAD II) h June Pacific Royal Court Minatomirai completed Aug. Takashima 2-chome Pedestrian Bridge opens Oct. Shincron Head Office opens Dec. Minato Mirai-hashi Bridge (Kokusai-odori Boulevard) opens 2009 Feb. General Incorporated Association Yokohama Minato Mirai 21 re-establish Apr. Nippon-maru Memorial Park reopens EXPO Y150150th Anniversary of Opening of the Port of Yokohama held (through Septem) June Zou-no-hana Park opens July Umi-Festa Yokohama held Hamamirai Walk opens Water Promenade opens Aug. Nissan Motor Co., Ltd., Global Headquarters opens Dec. Yokohama Blue Avenue opens 2010 Jan. Implementation of Minato Mirai 21 Shinko District Landscape Plan and Urban Landscape Conference Zone	June	M. M. MID SQUARE completed
Dec. MM Park Building opens 2008 Feb. M. M. TOWERS FORESIS completed Apr. Implementation of Minato Mirai 21 Central District Landscape Plan and Urban Landscape Conference Zone May The Fourth Tokyo International Conference on African Development (TICAD IV) h June Pacific Royal Court Minatomirai completed Aug. Takashima 2-chome Pedestrian Bridge opens Oct. Shincron Head Office opens Dec. Minato Mirai-hashi Bridge (Kokusai-odori Boulevard) opens 2009 Feb. General Incorporated Association Yokohama Minato Mirai 21 re-establish Apr. Nippon-maru Memorial Park reopens EXPO Y150:150th Anniversary of Opening of the Port of Yokohama held (through Septem) June Zou-no-hana Park opens July Umi-Festa Yokohama held Hamamirai Walk opens Water Promenade opens Aug. Nissan Motor Co., Ltd., Global Headquarters opens Dec. Yokohama Blue Avenue opens 2010 Jan. Implementation of Minato Mirai 21 Shinko District Landscape Plan and Urban Landscape Conference Zone	July	Takashima-Chuo Park opens
2008 Feb. M. M. TOWERS FORESIS completed Apr. Implementation of Minato Mirai 21 Central District Landscape Plan and Urban Landscape Conference Zone May The Fourth Tokyo International Conference on African Development (TICAD IV) h June Pacific Royal Court Minatomirai completed Aug. Takashima 2-chome Pedestrian Bridge opens Oct. Shincron Head Office opens Dec. Minato Mirai-hashi Bridge (Kokusai-odori Boulevard) opens 2009 Feb. General Incorporated Association Yokohama Minato Mirai 21 re-establish Apr. Nippon-maru Memorial Park reopens EXPO Y150:150th Anniversary of Opening of the Port of Yokohama held (through Septem) June Zou-no-hana Park opens July Umi-Festa Yokohama held Hamamirai Walk opens Water Promenade opens Aug. Nissan Motor Co., Ltd., Global Headquarters opens Dec. Yokohama Blue Avenue opens 2010 Jan. Implementation of Minato Mirai 21 Shinko District Landscape Plan and Urban Landscape Conference Zone	Nov.	Brillia Grande Minatomirai completed
Feb. M. M. TOWERS FORESIS completed Apr. Implementation of Minato Mirai 21 Central District Landscape Plan and Urban Landscape Conference Zone May The Fourth Tokyo International Conference on African Development (TICAD II) h June Pacific Royal Court Minatomirai completed Aug. Takashima 2-chome Pedestrian Bridge opens Oct. Shincron Head Office opens Dec. Minato Mirai-hashi Bridge (Kokusai-odori Boulevard) opens 2009 Feb. General Incorporated Association Yokohama Minato Mirai 21 re-establish Apr. Nippon-maru Memorial Park reopens EXPO Y150:150th Anniversary of Opening of the Port of Yokohama held (through Septem) June Zou-no-hana Park opens July Umi-Festa Yokohama held Hamamirai Walk opens Water Promenade opens Aug. Nissan Motor Co., Ltd., Global Headquarters opens Dec. Yokohama Blue Avenue opens 2010 Jan. Implementation of Minato Mirai 21 Shinko District Landscape Plan and Urban Landscape Conference Zone	Dec.	MM Park Building opens
Apr. Implementation of Minato Mirai 21 Central District Landscape Plan and Urban Landscape Conference Zone May The Fourth Tokyo International Conference on African Development (TICAD IV) h June Pacific Royal Court Minatomirai completed Aug. Takashima 2-chome Pedestrian Bridge opens Oct. Shincron Head Office opens Dec. Minato Mirai-hashi Bridge (Kokusai-odori Boulevard) opens 2009 Feb. General Incorporated Association Yokohama Minato Mirai 21 re-establish Apr. Nippon-maru Memorial Park reopens EXPO Y150:150th Anniversary of Opening of the Port of Yokohama held (through Septem) June Zou-no-hana Park opens July Umi-Festa Yokohama held Hamamirai Walk opens Water Promenade opens Aug. Nissan Motor Co., Ltd., Global Headquarters opens Dec. Yokohama Blue Avenue opens 2010 Jan. Implementation of Minato Mirai 21 Shinko District Landscape Plan and Urban Landscape Conference Zone		2008
and Urban Landscape Conference Zone May The Fourth Tokyo International Conference on African Development (TICAD IV) h June Pacific Royal Court Minatomirai completed Aug. Takashima 2-chome Pedestrian Bridge opens Oct. Shincron Head Office opens Dec. Minato Mirai-hashi Bridge (Kokusai-odori Boulevard) opens 2009 Feb. General Incorporated Association Yokohama Minato Mirai 21 re-establish Apr. Nippon-maru Memorial Park reopens EXPO Y150:150th Anniversary of Opening of the Port of Yokohama held (through Septem) June Zou-no-hana Park opens July Umi-Festa Yokohama held Hamamirai Walk opens Water Promenade opens Aug. Nissan Motor Co., Ltd., Global Headquarters opens Dec. Yokohama Blue Avenue opens 2010 Jan. Implementation of Minato Mirai 21 Shinko District Landscape Plan and Urban Landscape Conference Zone	Feb.	M. M. TOWERS FORESIS completed
June Pacific Royal Court Minatomirai completed Aug. Takashima 2-chome Pedestrian Bridge opens Oct. Shincron Head Office opens Dec. Minato Mirai-hashi Bridge (Kokusai-odori Boulevard) opens 2009 Feb. General Incorporated Association Yokohama Minato Mirai 21 re-establish Apr. Nippon-maru Memorial Park reopens EXPO Y150:150th Anniversary of Opening of the Port of Yokohama held (through Septem) June Zou-no-hana Park opens July Umi-Festa Yokohama held Hamamirai Walk opens Water Promenade opens Aug. Nissan Motor Co., Ltd., Global Headquarters opens Dec. Yokohama Blue Avenue opens 2010 Jan. Implementation of Minato Mirai 21 Shinko District Landscape Plan and Urban Landscape Conference Zone	Apr.	Implementation of Minato Mirai 21 Central District Landscape Plan and Urban Landscape Conference Zone
Aug. Takashima 2-chome Pedestrian Bridge opens Oct. Shincron Head Office opens Dec. Minato Mirai-hashi Bridge (Kokusai-odori Boulevard) opens 2009 Feb. General Incorporated Association Yokohama Minato Mirai 21 re-establish Apr. Nippon-maru Memorial Park reopens EXPO Y150:150th Anniversary of Opening of the Port of Yokohama held (through Septem) July Umi-Festa Yokohama held Hamamirai Walk opens Water Promenade opens Aug. Nissan Motor Co., Ltd., Global Headquarters opens Dec. Yokohama Blue Avenue opens 2010 Jan. Implementation of Minato Mirai 21 Shinko District Landscape Plan and Urban Landscape Conference Zone	May	The Fourth Tokyo International Conference on African Development (TICAD IV) hel
Oct. Shincron Head Office opens Dec. Minato Mirai-hashi Bridge (Kokusai-odori Boulevard) opens 2009 Feb. General Incorporated Association Yokohama Minato Mirai 21 re-establish Apr. Nippon-maru Memorial Park reopens EXPO Y150:150th Anniversary of Opening of the Port of Yokohama held (through Septem) June Zou-no-hana Park opens July Umi-Festa Yokohama held Hamamirai Walk opens Water Promenade opens Aug. Nissan Motor Co., Ltd., Global Headquarters opens Dec. Yokohama Blue Avenue opens 2010 Jan. Implementation of Minato Mirai 21 Shinko District Landscape Plan and Urban Landscape Conference Zone	June	Pacific Royal Court Minatomirai completed
Dec. Minato Mirai-hashi Bridge (Kokusai-odori Boulevard) opens 2009 Feb. General Incorporated Association Yokohama Minato Mirai 21 re-establish Apr. Nippon-maru Memorial Park reopens EXPO Y150:150th Anniversary of Opening of the Port of Yokohama held (through Septem) June Zou-no-hana Park opens July Umi-Festa Yokohama held Hamamirai Walk opens Water Promenade opens Aug. Nissan Motor Co., Ltd., Global Headquarters opens Dec. Yokohama Blue Avenue opens 2010 Jan. Implementation of Minato Mirai 21 Shinko District Landscape Plan and Urban Landscape Conference Zone	Aug.	Takashima 2-chome Pedestrian Bridge opens
2009 Feb. General Incorporated Association Yokohama Minato Mirai 21 re-establish Apr. Nippon-maru Memorial Park reopens EXPO Y150:150th Anniversary of Opening of the Port of Yokohama held (through Septem) July Umi-Festa Yokohama held Hamamirai Walk opens Water Promenade opens Aug. Nissan Motor Co., Ltd., Global Headquarters opens Dec. Yokohama Blue Avenue opens 2010 Jan. Implementation of Minato Mirai 21 Shinko District Landscape Plan and Urban Landscape Conference Zone	Oct.	Shincron Head Office opens
Feb. General Incorporated Association Yokohama Minato Mirai 21 re-establish Apr. Nippon-maru Memorial Park reopens EXPO Y150:150th Anniversary of Opening of the Port of Yokohama held (through Septem) July Umi-Festa Yokohama held Hamamirai Walk opens Water Promenade opens Aug. Nissan Motor Co., Ltd., Global Headquarters opens Dec. Yokohama Blue Avenue opens 2010 Jan. Implementation of Minato Mirai 21 Shinko District Landscape Plan and Urban Landscape Conference Zone	Dec.	Minato Mirai-hashi Bridge (Kokusai-odori Boulevard) opens
Apr. Nippon-maru Memorial Park reopens EXPO Y150:150th Anniversary of Opening of the Port of Yokohama held (through Septem) June Zou-no-hana Park opens July Umi-Festa Yokohama held Hamamirai Walk opens Water Promenade opens Aug. Nissan Motor Co., Ltd., Global Headquarters opens Dec. Yokohama Blue Avenue opens 2010 Jan. Implementation of Minato Mirai 21 Shinko District Landscape Plan and Urban Landscape Conference Zone		2009
EXPO Y150:150th Anniversary of Opening of the Port of Yokohama held (through Septem July Umi-Festa Yokohama held Hamamirai Walk opens Water Promenade opens Aug. Nissan Motor Co., Ltd., Global Headquarters opens Dec. Yokohama Blue Avenue opens 2010 Jan. Implementation of Minato Mirai 21 Shinko District Landscape Plan and Urban Landscape Conference Zone	Feb.	General Incorporated Association Yokohama Minato Mirai 21 re-established
July Umi-Festa Yokohama held Hamamirai Walk opens Water Promenade opens Aug. Nissan Motor Co., Ltd., Global Headquarters opens Dec. Yokohama Blue Avenue opens 2010 Jan. Implementation of Minato Mirai 21 Shinko District Landscape Plan and Urban Landscape Conference Zone	Apr.	Nippon-maru Memorial Park reopens
July Umi-Festa Yokohama held Hamamirai Walk opens Water Promenade opens Aug. Nissan Motor Co., Ltd., Global Headquarters opens Dec. Yokohama Blue Avenue opens 2010 Jan. Implementation of Minato Mirai 21 Shinko District Landscape Plan and Urban Landscape Conference Zone		EXPO Y150:150th Anniversary of Opening of the Port of Yokohama held (through September)
Hamamirai Walk opens Water Promenade opens Aug. Nissan Motor Co., Ltd., Global Headquarters opens Dec. Yokohama Blue Avenue opens 2010 Jan. Implementation of Minato Mirai 21 Shinko District Landscape Plan and Urban Landscape Conference Zone	June	Zou-no-hana Park opens
Water Promenade opens Aug. Nissan Motor Co., Ltd., Global Headquarters opens Dec. Yokohama Blue Avenue opens 2010 Jan. Implementation of Minato Mirai 21 Shinko District Landscape Plan and Urban Landscape Conference Zone	July	Umi-Festa Yokohama held
Aug. Nissan Motor Co., Ltd., Global Headquarters opens Dec. Yokohama Blue Avenue opens 2010 Jan. Implementation of Minato Mirai 21 Shinko District Landscape Plan and Urban Landscape Conference Zone		Hamamirai Walk opens
Dec. Yokohama Blue Avenue opens 2010 Jan. Implementation of Minato Mirai 21 Shinko District Landscape Plan and Urban Landscape Conference Zone		Water Promenade opens
Jan. Implementation of Minato Mirai 21 Shinko District Landscape Plan and Urban Landscape Conference Zone	Aug.	Nissan Motor Co., Ltd., Global Headquarters opens
Jan. Implementation of Minato Mirai 21 Shinko District Landscape Plan and Urban Landscape Conference Zone	Dec.	Yokohama Blue Avenue opens
and Urban Landscape Conference Zone		2010
Mar. TOC Minatomirai (now HULIC Minatomirai) opens		and Urban Landscape Conference Zone
	Mar.	TOC Minatomirai (now HULIC Minatomirai) opens
		New Otani Inn Yokohama opens (now New Otani Inn Yokohama Premium)

Minatomirai-hodokyo Footbridge opens

^	Start of work
Apr.	FUJI XEROX R&D SQUARE (now FUJIFILM Business Innovation Japan Corp.) opens
June	Minatomirai Center Building opens
Nov.	
	2011
Mar.	Land readjustment completed
May	Takashima Suisaisen Park opens
Sep.	
Dec.	Designated Future City and Comprehensive Special Zone for International Competitiveness Development
	2012
Jan.	Designated Urban Renaissance Urgent Redevelopment Area
	MM Grand Central Tower opens
Mar.	YOKOHAMA MITSUI BUILDING opens
	Minato Mirai 21 Area Management Charter enacted
	2013
Mar.	Minato Mirai Tunnel opens
June	The Fifth Tokyo International Conference on African Development (TICAD V) held
	MARK IS Minatomirai opens
Aug.	Audi Minato Mirai opens
Nov.	THE GRAND ORIENTAL MINATOMIRAI opens
	2014
Feb.	ANNIVERSAIRE MINATOMIRAI YOKOHAMA opens
Mar.	The 38th Intergovernmental Panel on Climate Change (IPCC) held
Apr.	PRYME GALLERY MINATOMIRAI opens
May	YOKOHAMA i-MARK PLACE opens
Oct.	Shincron Head Office / The Annex opens
	2015
Apr.	Global Learning Center opens
	2016
Mar.	MARINE & WALK YOKOHAMA opens
Aug.	Minato Mirai Academy Building opens
Sep.	OK Minatomirai Building opens
	2017
Feb.	BRANZ TOWER Minatomiral completed
Feb. Mar.	BRANZ TOWER Minatomirai completed BLUE HARBOR TOWER Minatomirai completed
	<u>'</u>
	BLUE HARBOR TOWER Minatomirai completed
Mar.	BLUE HARBOR TOWER Minatomirai completed 33rd National Urban Greenery Fair Yokohama held
Mar.	BLUE HARBOR TOWER Minatomirai completed 33rd National Urban Greenery Fair Yokohama held The 50th Asian Development Bank (ADB) Annual Meeting held
Mar.	BLUE HARBOR TOWER Minatomirai completed 33rd National Urban Greenery Fair Yokohama held The 50th Asian Development Bank (ADB) Annual Meeting held Yokohama Nomura Building opens
Mar. May June	BLUE HARBOR TOWER Minatomirai completed 33rd National Urban Greenery Fair Yokohama held The 50th Asian Development Bank (ADB) Annual Meeting held Yokohama Nomura Building opens PRYME COAST MINATOMIRAI opens
Mar. May June	BLUE HARBOR TOWER Minatomirai completed 33rd National Urban Greenery Fair Yokohama held The 50th Asian Development Bank (ADB) Annual Meeting held Yokohama Nomura Building opens PRYME COAST MINATOMIRAI opens OCEAN GATE MINATO MIRAI opens

Aug.	The Seventh Tokyo International Conference on African Development (TICAD7) h
Sep.	Keikyu Group Headquarters opens
	Holding of the 2019 Rugby World Cup (placement of fan zone)
Oct.	SHINKO PIER CRUISE TERMINAL (YOKOHAMA HAMMERHEAD) open
	InterContinental Yokohama Pier 8 opens
	2020
Mar.	KT building opens
Apr.	YOKOHAMA TOKYU REI HOTEL opens
	YOKOHAMA GRANGATE opens
	King Mall-kyo Bridge opens
	PACIFICO Yokohama North opens
June	Sakuramirai-hashi Bridge opens
July	PIA ARENA MM opens
Aug.	Hammerhead Park opens
Sep.	YOKOHAMA BAYCOURT CLUB HOTEL & SPA RESORT+ THE KAHALA HOTEL & RESORT YOKOHAMA oper
Dec.	Murata Manufacturing Minato MIRAI Innovation Center opens
	Megami-bashi Bridge opens
	2021
Apr.	Kanagawa University Minato Mirai Campus opens
	Metropolitan Expressway Co., Ltd. Kanagawa Bureau opens
	YOKOHAMA AIR CABIN opens
Aug.	DREAM DOOR YOKOHAMA HAMMERHEAD opens
Dec.	the square hotel Yokohama Minatomirai opens
	2022
Mar.	LG YOKOHAMA INNOVATION CENTER opens
	Yokohama Gate Tower opens
Apr.	Designated Decarbonization Leading Area
June	THE WESTIN YOKOHAMA, The Apartment Bay YOKOHAMA ope
	Yokohama Port Museum reopens
Dec.	Yokohama Aka-Renga Soko reopens
	2023
Jan.	Minato Mirai-odori 2go Footbridge opens
Apr.	Yokohama Connect Square opens
May	Mitsui Garden Hotel YOKOHAMA MINATOMIRAI Premier opens
	Yokohama Shinkō Government Office Building opens
Sep.	Music Terrace(K-Arena Yokohama·Hilton Yokohama·K-Tower Yokohama) opens
	LIVINGTOWN Minato Mirai opens
	2024
Feb.	Work begins on MinatoMirai21 Central District Block 52 Development Project
Mar.	YOKOHAMA SYMPHOSTAGE completed
	Work begins on RINKO PARK PROJECT(*)

9